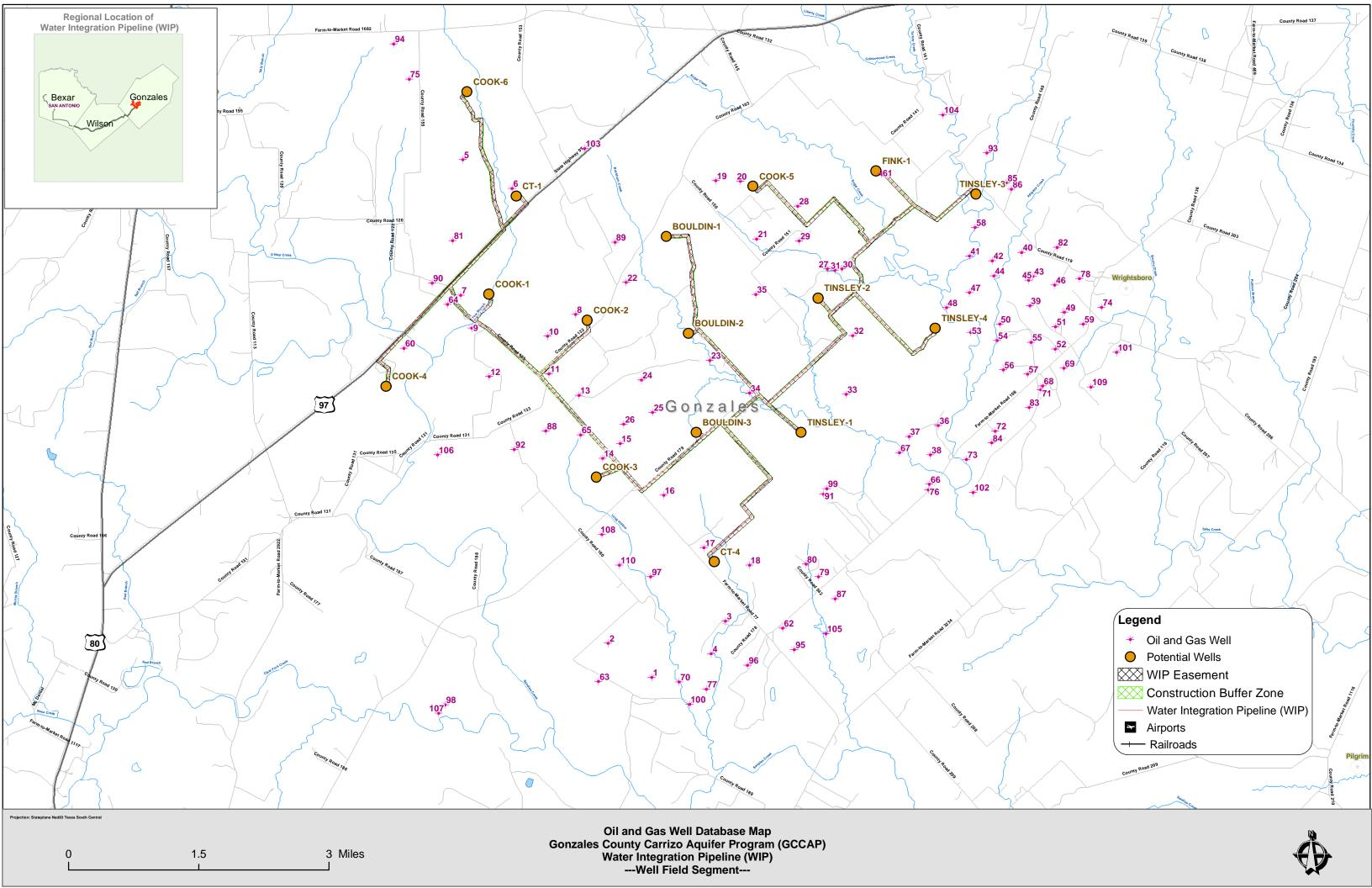
FIGURES

Figure 1:

Oil and Gas Database Map





APPENDIX A

REGULATORY DATABASE REVIEW





RADIUS REPORT

Property:

Gonzales County Well Field Gonzales County, TX Project # 17,370 Acres

Prepared For: Drash Consulting Engineers

Job #: 15284 / Date: 04/15/04

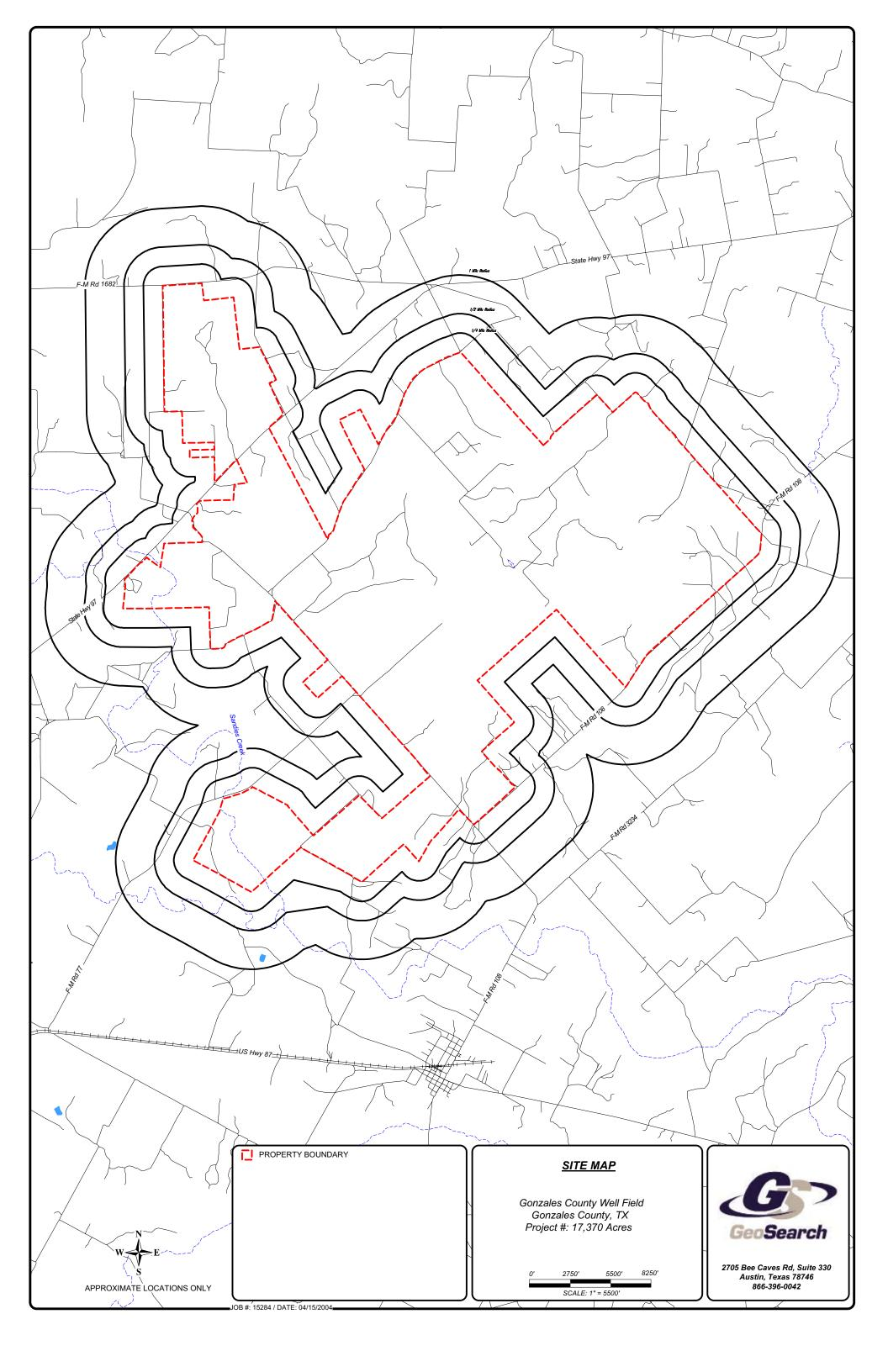
GeoSearch Database findings summary

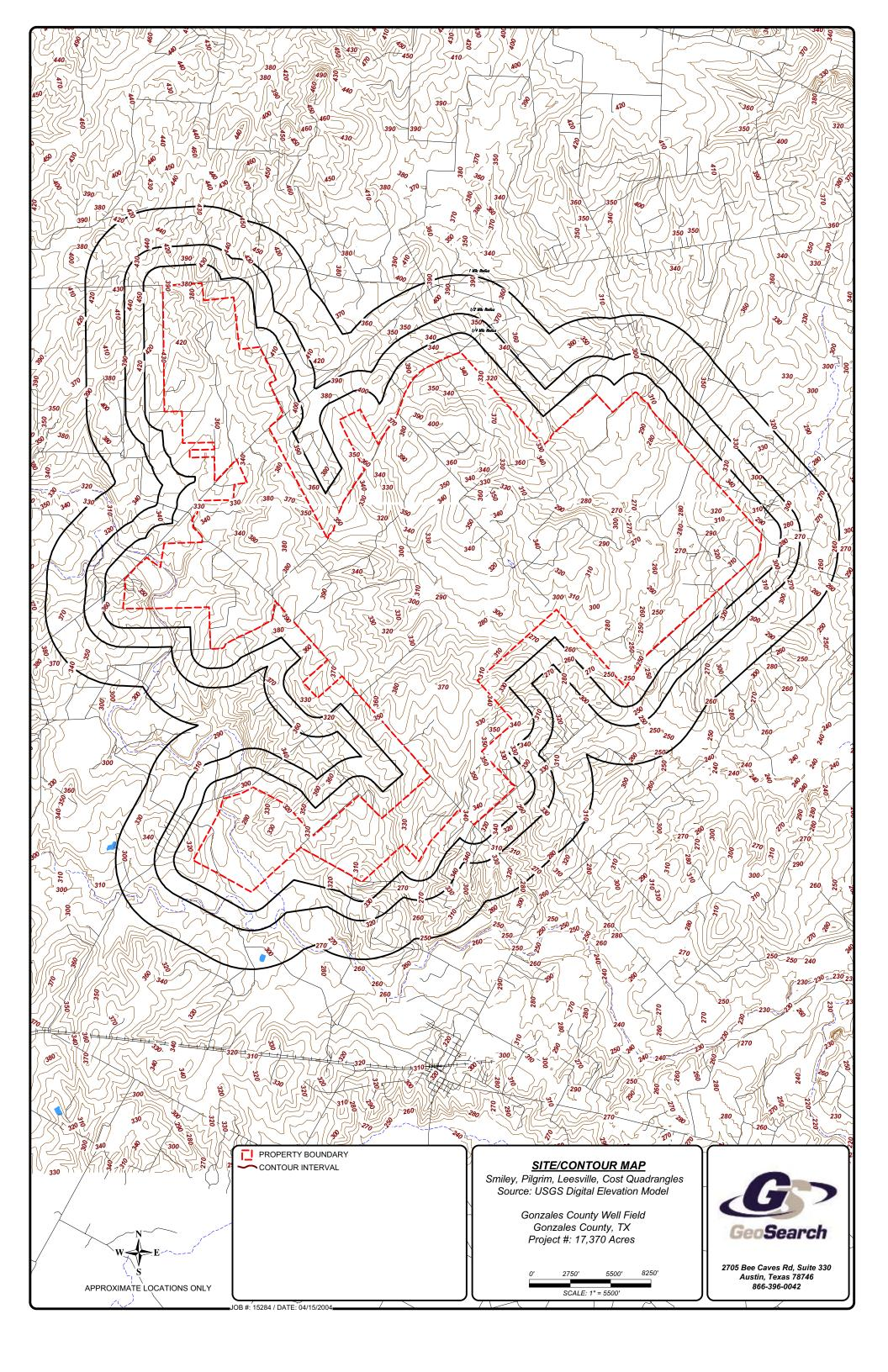
DATABASE	ACRONYM	LOCA- TABLE	UNLOCA- TABLE	SEARCH RADIUS
FEDERAL				
NATIONAL PRIORITY LIST	NPL	0	0	1.000 mi
DELISTED NATIONAL PRIORITY LIST	DNPL	0	0	1.000 mi
COMPREHENSIVE ENVIRONMENTAL RESPONSE, COMPENSATION & LIABILITY INFORMATION SYSTEM	CERCLIS	0	0	0.500 mi
NO FURTHER REMEDIAL ACTION PLANNED	NFRAP	0	1	0.500 mi
RESOURCE CONSERVATION & RECOVERY ACT INFORMATION SYSTEM - CORRECTIVE ACTION	RCRISC	0	0	1.000 mi
RESOURCE CONSERVATION & RECOVERY ACT INFORMATION SYSTEM - TREATMENT, STORAGE & DISPOSAL	RCRIST	0	0	0.500 mi
RESOURCE CONSERVATION & RECOVERY ACT INFORMATION SYSTEM - GENERATOR / HANDLER	RCRISG	0	0	0.250 mi
EMERGENCY RESPONSE NOTIFICATION SYSTEM	ERNS	0	0	0.250 mi
STATE				
STATE SUPERFUND	TXSF	0	0	1.000 mi
LEAKING PETROLEUM STORAGE TANK	LPST	0	0	0.500 mi
PETROLEUM STORAGE TANKS	PST	0	5	0.250 mi
SPILLS LISTING	SPILLS	0	0	0.250 mi
MUNICIPAL SOLID WASTE LANDFILL SITES	MSWLF	0	0	0.500 mi
VOLUNTARY CLEANUP PROGRAM	VCP	0	0	0.500 mi
CLOSED & ABANDONED LANDFILL INVENTORY	CALF	0	0	0.500 mi
TOTAL		0	6	


Disclaimer - The information provided in this report was obtained from a variety of public sources. GeoSearch cannot insure and makes no warranty or representation as to the accuracy, reliability, quality, errors occurring from data conversion or the customer's interpretation of this report. This report was made for the exclusive use by GeoSearch for its clients only. Therefore, this report may not contain sufficient information for other purposes or parties. GeoSearch and its partners, employees, officers and independent contractors cannot be held liable for actual, incidental, consequential, special or exemplary damages suffered by a customer resulting directly or indirectly from any information provided by GeoSearch.



2705 Bee Caves Rd, Suite 330 · Austin, Texas 78746 · phone: 1-866-396-0042 · fax: 512-472-9967









Environmental Data Services

REPORT SUMMARY OF UNLOCATABLE SITES

The list below identifies sites that are found to be unlocatable due to vague or incomplete location information. Sites on this list may or may not be located within the area searched for this report.

DATABASE TYPE	SITE ID#	SITE NAME	ADDRESS	СІТҮ	ZIP CODE
NFRAP	TXD981601727	LINDEMANN FERTILIZER	HWY 97 .5 MI E OF FM 466	COST	78614
PST	0040516	GUADALUPE VALLEY TELEPHONE CO-OP	67 E FM 466	COST	78614
PST	0055993	LINDEMANN FERTILIZER SERV INC	HCR-01	COST	78614
PST	0060236	SMILEY PRODUCE & FEED	FM 108	SMILEY	78159
PST	0071717	WILLIAM FINK & SON	3 MI W OF COST CR 140	COST	78614
PST	0072033	HOLMES FOODS INC	FM 108	GONZALES	78629



ENVIRONMENTAL RECORDS DEFINITIONS - FEDERAL

CERCLIS	Comprehensive Environmental Response, Compensa Liability Information System	tion & (12/2003)	ASTM
Compre databas	IS is the repository for site and non-site specific Superfunc- ehensive Environmental Response, Compensation and Lia se contains an extract of sites that have been investigated ated for potential environmental risk.	bility Act (CERCL	A). This
DNPL	Delisted National Priority List	(12/2003)	ASTM
where r and the	tabase includes U.S. Environmental Protection Agency (E emedies have proven to be satisfactory or sites where the site is no longer appropriate for inclusion on the NPL, and r has occurred.	original analyses	were inaccurate,
ERNS	Emergency Response Notification System	(12/2002)	ASTM
comes	PA database contains data on reported releases of oil and from spill reports made to the EPA, U.S. Coast Guard, the bartment of Transportation.		
FINDS	Facility Index System	(2/2003)	ASTM Suplemental
FINDS	data is a comprehensive listing of facilities regulated unde database provides some basic information about each fac PA databases.	•	
HMIRS	Hazardous Materials Incident Reporting System	(2/2004)	ASTM Suplemental
	IIRS database contains unintentional hazardous materials Department of Transportation.	release informatio	on reported to
NFRAP	No Further Remedial Action Planned	(12/2003)	ASTM
assessi initial in	tabase includes sites, which have been determined by the ment, to no longer pose a significant risk or require further vestigation, no contamination was found, contamination w ination was not serious enough to require Federal Superfu	activity under CEI as quickly remove	RCLA. After ed or
NPDES	National Pollutant Discharge Elimination System	(2/2003)	ASTM Suplemental
	tion in this database is extracted from the (PCS) Water Pese which is used by EPA to track surface water permits iss	•	
NPL	National Priority List	(12/2003)	ASTM
 This da	tabase includes U.S. Environmental Protection Agency (E	PA) National Prior	ity List sites that

This database includes U.S. Environmental Protection Agency (EPA) National Priority List sites that fall under the EPA's Superfund program, established to fund the cleanup of the most serious uncontrolled or abandoned hazardous waste sites identified for possible long-term remedial action.



ENVIRONMENTAL RECORDS DEFINITIONS - FEDERAL

RCRIS Resource Conservation & Recovery Act Information System (1/2004) ASTM

This databases include Handlers, Generators (Large, Small, and Exempt), Transporters, Violations, Corrective Actions, and Treatment, Storage & Disposal Facilities (TSD) (this database includes selective information on sites which handle, generate, transport, store, treat, or dispose of hazardous wastes). See RCRIS Description page for more information.

TRI	Toxics Release Inventory	(12/2002) ASTM Suplemental
-----	--------------------------	----------------------------

This EPA database includes information about releases and transfers of toxic chemicals from manufacturing facilities.



ENVIRONMENTAL RECORDS DEFINITIONS - STATE

BSA Brownfields Site Assessments (6/2003) ASTM Suplemental

The BSA database includes relevant information on contaminated Brownfields properties that are being cleaned.

CALF Closed & Abandoned Landfill Inventory

TCEQ, under a contract with Texas State University, and in cooperation with the 24 regional Council of Governments in the State, has located over 4,000 closed and abandoned municipal solid waste landfills throughout Texas. This listing contains "unauthorized sites". Unauthorized sites have no permit and are considered abandoned. The information available for each site varies in detail.

IHW Industrial And Hazardous Waste (9/2003) ASTM Suplementa

Owner and facility information is included in this database of industrial and hazardous waste sites. Industrial waste is waste that results from or is incidental to operations of industry, manufacturing, mining, or agriculture. Hazardous waste is defined as any solid waste listed as hazardous or possesses one or more hazardous characteristics as defined in federal waste regulations.

IOP	Innocent Owner / Operator	(1/2004)	ASTM Suplemental

Texas Innocent Owner / Operator (IOP) provides a certificate to an innocent owner or operator if their property is contaminated as a result of a release or migration of contaminants from a source or sources not located on the property, and they did not cause or contribute to the source or sources of contamination.

LPST Leaking Petroleum Storage Tank	(12/2003)	ASTM
-------------------------------------	-----------	------

The Leaking Underground Storage Tank listing is derived from the Petroleum Storage Tank (PST) database and is maintained by the Texas Commission on Environmental Quality (TCEQ). This database includes facilities with reported leaking petroleum storage tanks.

MSWLF Municipal Solid Waste Landfill Sites	(3/2003)	ASTM
--	----------	------

Sites listed within a solid waste landfill database may include active landfills and inactive landfills, where solid waste is treated or stored.

PST	Petroleum Storage Tank	(12/2003)	ASTM
-----	------------------------	-----------	------

The Underground Storage Tank listing is derived from the Petroleum Storage Tank database which is administered by the TCEQ (Texas Commission on Environmental Quality). Both Underground storage tanks (USTs) and Aboveground storage tanks (ASTs) are included in this report.

The Texas Commission on Environmental Quality provides this database. Information includes releases of hazardous or potential hazardous chemical/materials into the environment.

TXSF State Superfund	(5/2003)	ASTM
----------------------	----------	------

The state Superfund program mission is to remediate abandoned or inactive sites within the state



ASTM

ENVIRONMENTAL RECORDS DEFINITIONS - STATE

that pose an unacceptable risk to public health and safety or the environment, but which do not qualify for action under the federal Superfund program (NPL - National Priority Listing). Information in this database includes any recent developments and the anticipated action for these sites.

VCP	Voluntary Cleanup Program	(1/2004)	ASTM Suplemental

The Texas Voluntary Cleanup Program (VCP) provides administrative, technical, and legal incentives to encourage the cleanup of contaminated sites in Texas. Since all non-responsible parties, including future lenders and landowners, receive protection from liability to the state of Texas for cleanup of sites under the VCP, most of the constraints for completing real estate transactions at those sites are eliminated. As a result, many unused or underused properties may be restored to economically productive or community beneficial uses.



RCRIS – Descriptions

<u>Acronyms</u>

RCRISG – RCRIS GENERATOR/HANDLER RCRIST – RCRIS TSD RCRISC – RCRIS CORRECTIVE ACTION

Generator Types

Large Quantity Generators:

- Generate 1,000 kg or more of hazardous waste during any calendar month; or
- Generate more than 1 kg of acutely hazardous waste during any calendar month; or
- Generate more than 100 kg of any residue or contaminated soil, waste or other debris resulting from the cleanup of a spill, into or on any land or water, or acutely hazardous waste during any calendar month; or
- Generate 1 kg or less of acutely hazardous waste during any calendar month, and accumulate more than 1kg of of acutely hazardous waste at any time; or
- Generate 100 kg or less of any residue or contaminated soil, waste or other debris resulting from the cleanup of a spill, into or on any land or water, of acutely hazardous waste during any calendar month, and accumulated more than 100 kg or that material at any time.

Small Quantity Generators:

- Generate more than 100 and less than 1000 kilograms of hazardous waste during any calendar month and accumulate less than 6000 kg of hazardous waste at any time; or
- Generate 100 kg or less of hazardous waste during any calendar month, and accumulate more than 1000 kg of hazardous waste at any time.

Conditionally Exempt Small Quantity Generators:

- Generate 100 kilograms or less of hazardous waste per calendar month, and accumulate 1000 kg or less of hazardous waste at any time; or
- Generate one kilogram or less of acutely hazardous waste per calendar month, and accumulate at any time:
 - 1 kg or less of acutely hazardous waste; or
 - 100 kg or less of any residue or contaminated soil, waste or other debris resulting from the cleanup of a spill, into or on any land or water, or acutely hazardous waste; or
- Generate 100 kg or less of any residue or contaminated soil, waste or other debris resulting from the cleanup of a spill, into or on any land or water, or acutely hazardous waste during any calendar month, and accumulate at any time:
 - 1 kg or less of acutely hazardous waste; or
 - 100 kg or less of any residue or contaminated soil, waste or other debris resulting from the cleanup of a spill, into or on any land or water, of acutely hazardous waste.

TSD Indicator: Indicates that the handler is engaged in the treatment, storage or disposal of hazardous waste. Allowed Values: TSD

Not a TSD, Verified Not a TSD, Unverified

Transporter Indicator: Indicates that the handler is engaged in the transportation of hazardous waste.

Allowed Values: Handler transports wastes for hire (i.e., commercial transport) Handler transports wastes for self Handler transports wastes, but commercial status is unknown Not a transporter, verified

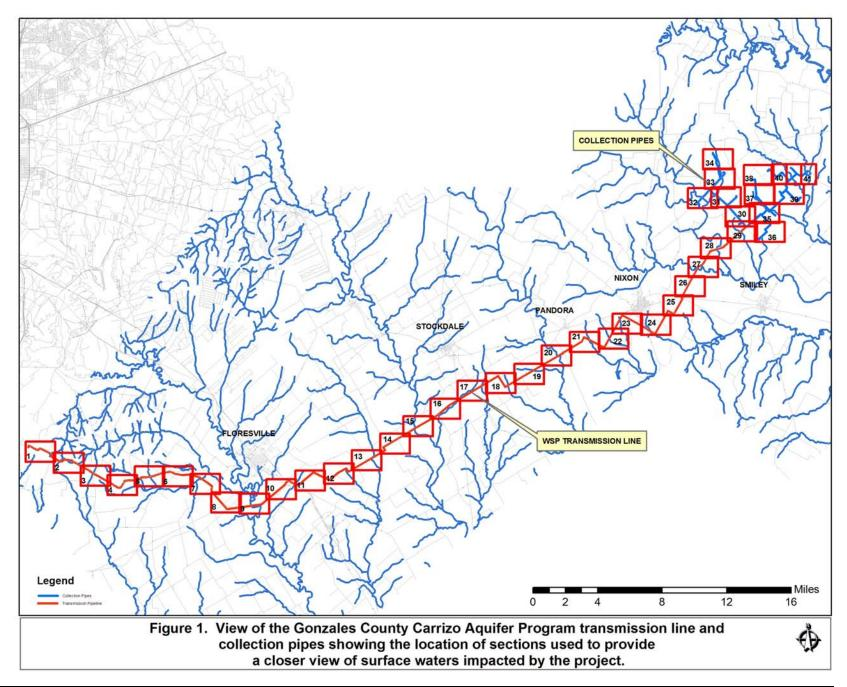
Unverified

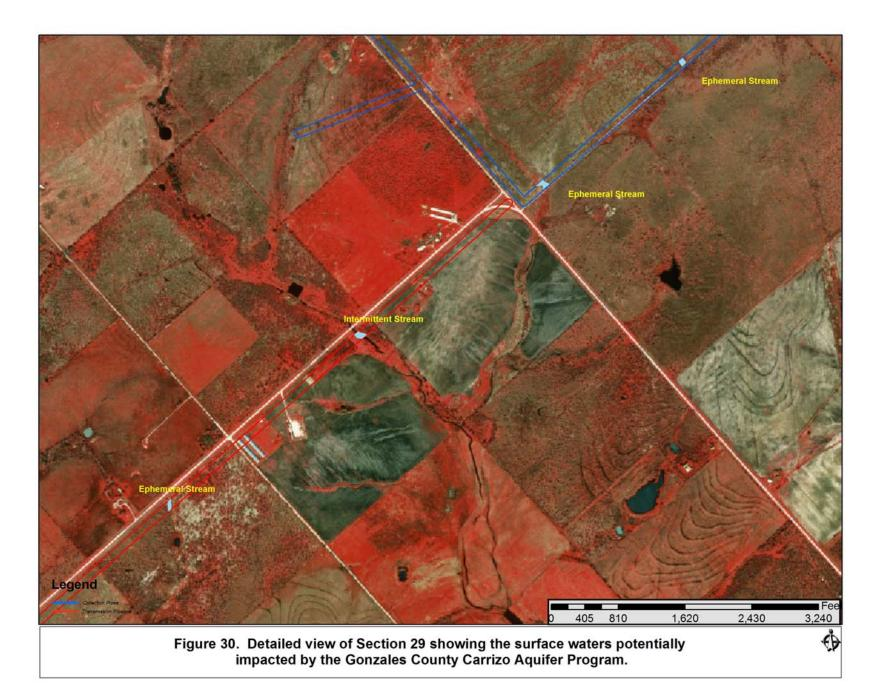


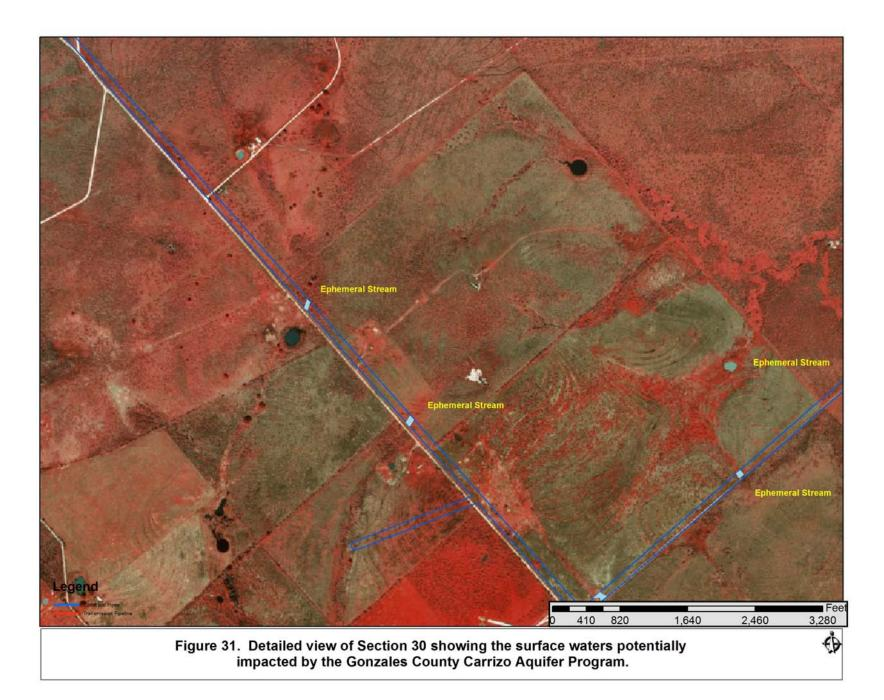
APPENDIX B

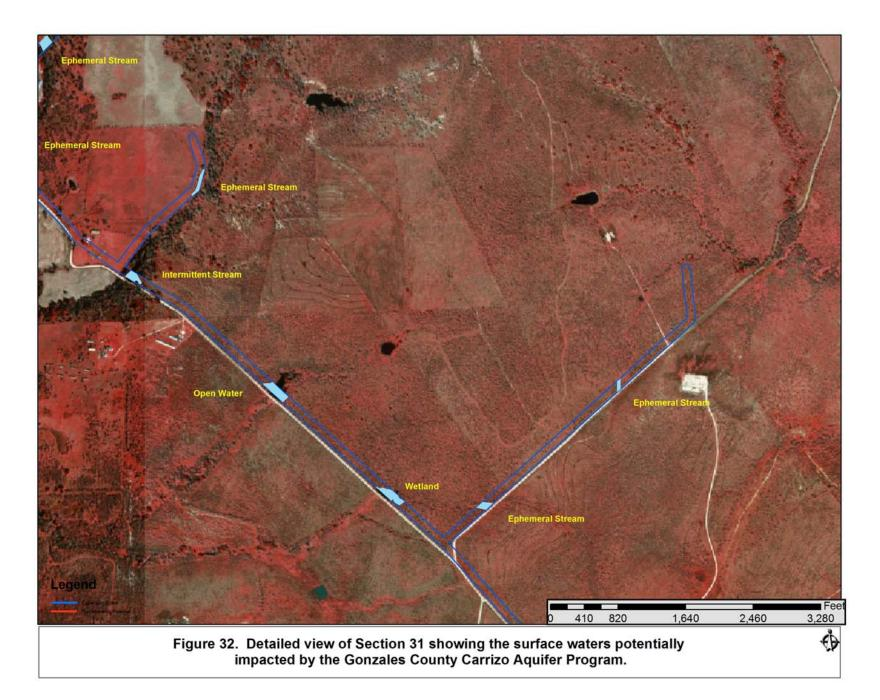
PRELIMINARY SURFACE WATER ASSESSMENT











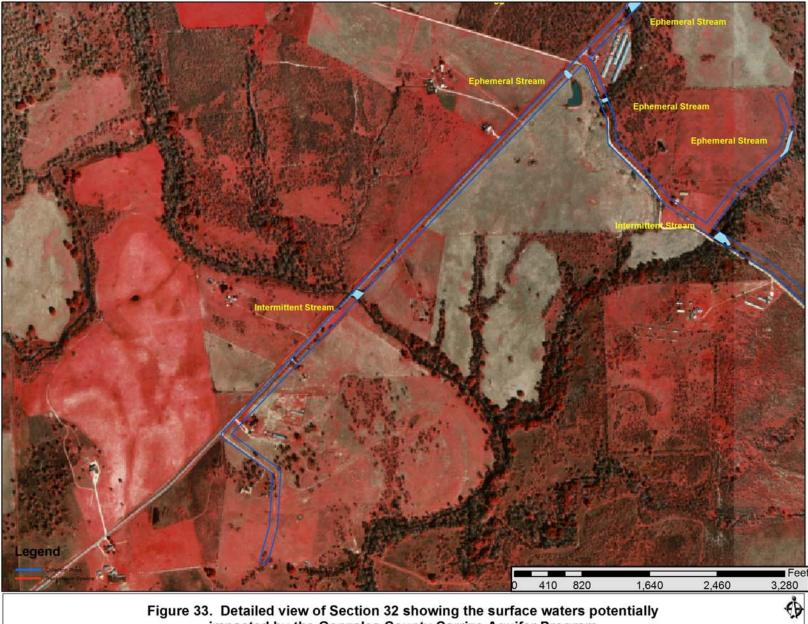
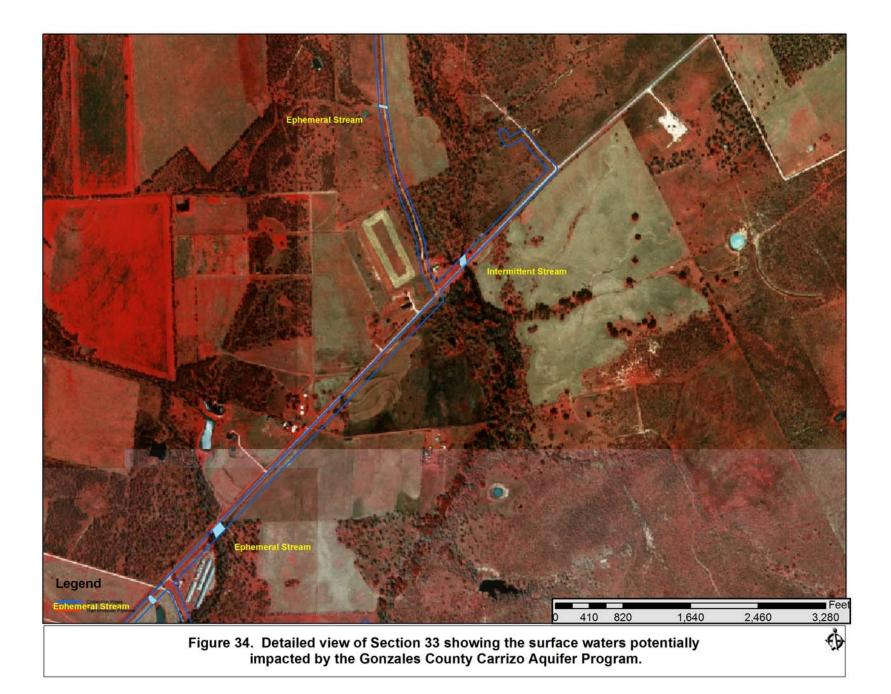
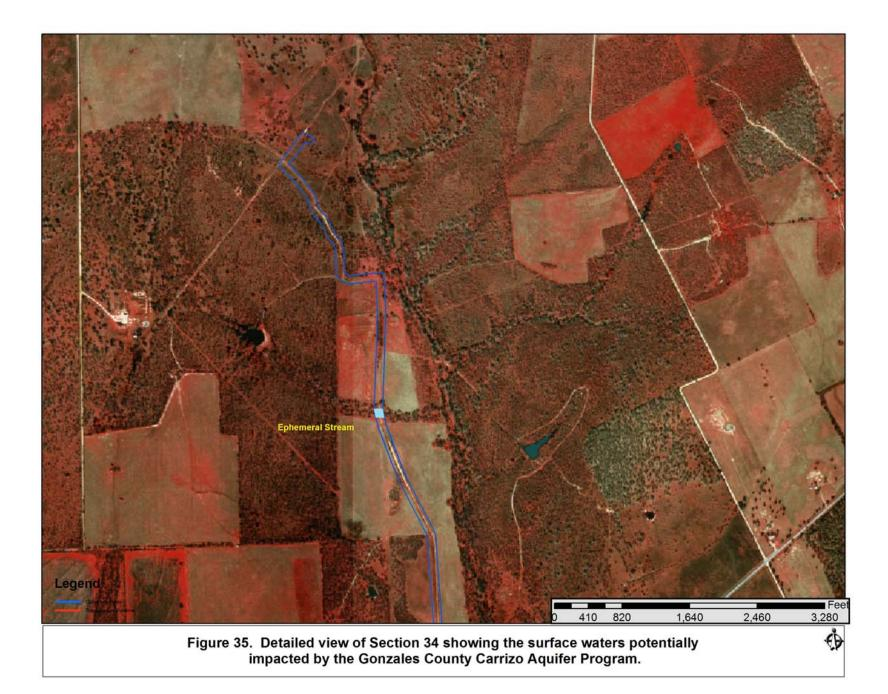
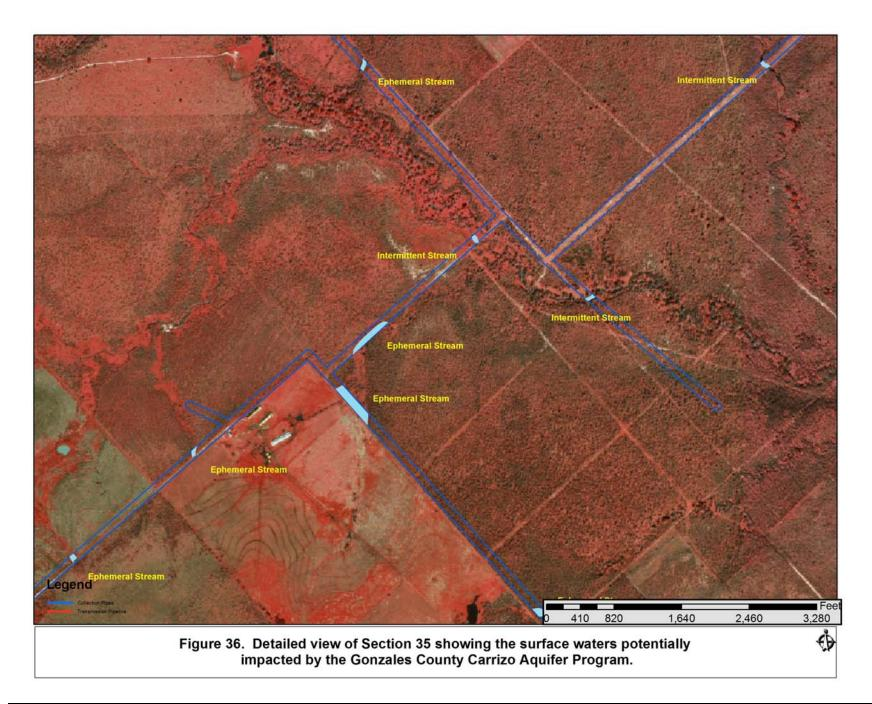
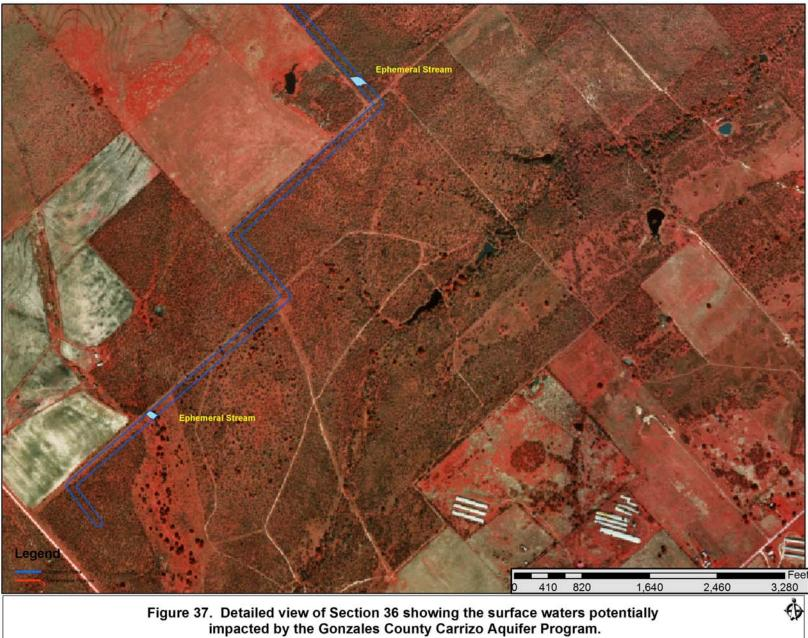


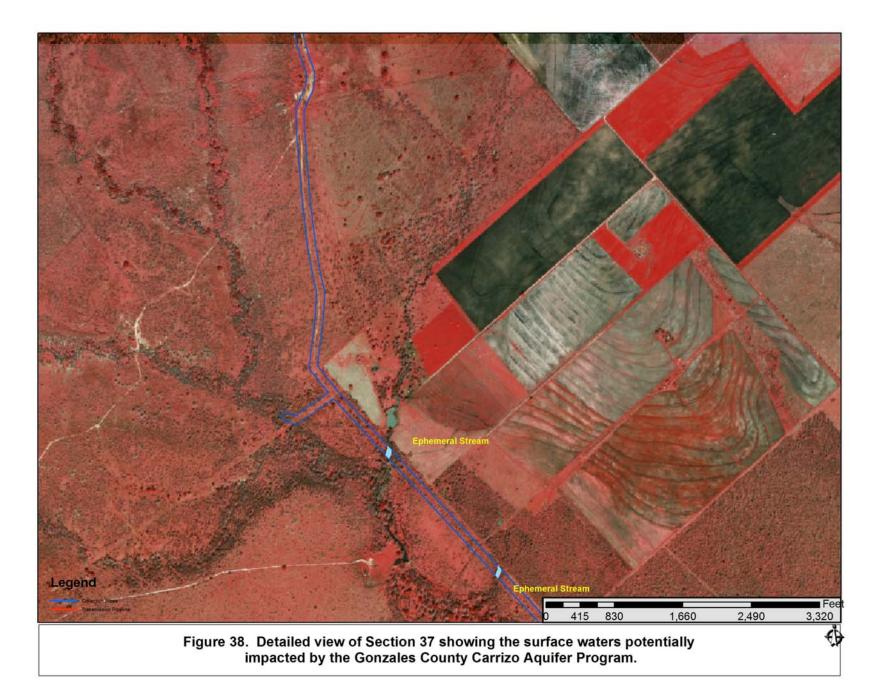
Figure 33. Detailed view of Section 32 showing the surface waters potentially impacted by the Gonzales County Carrizo Aquifer Program.






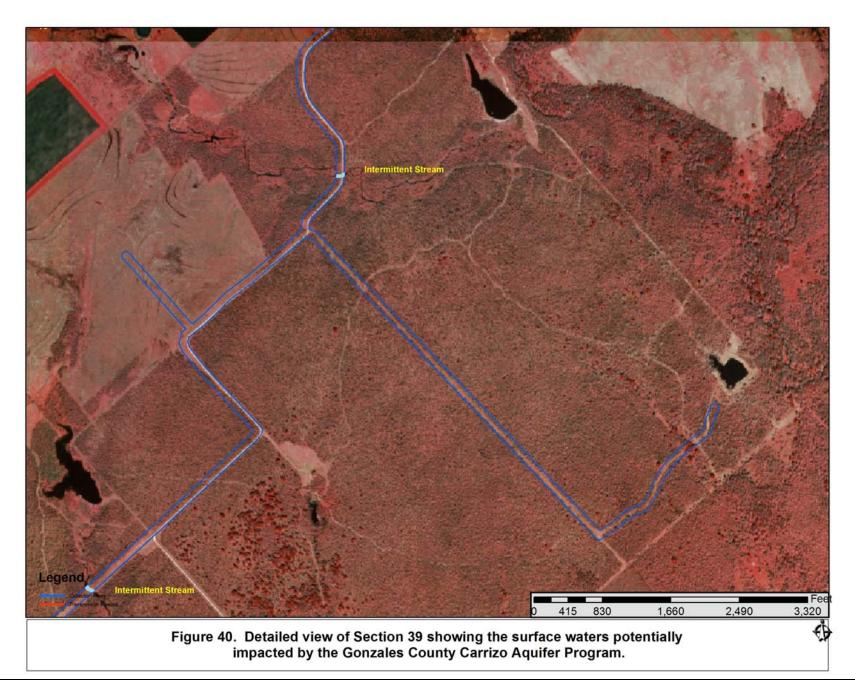


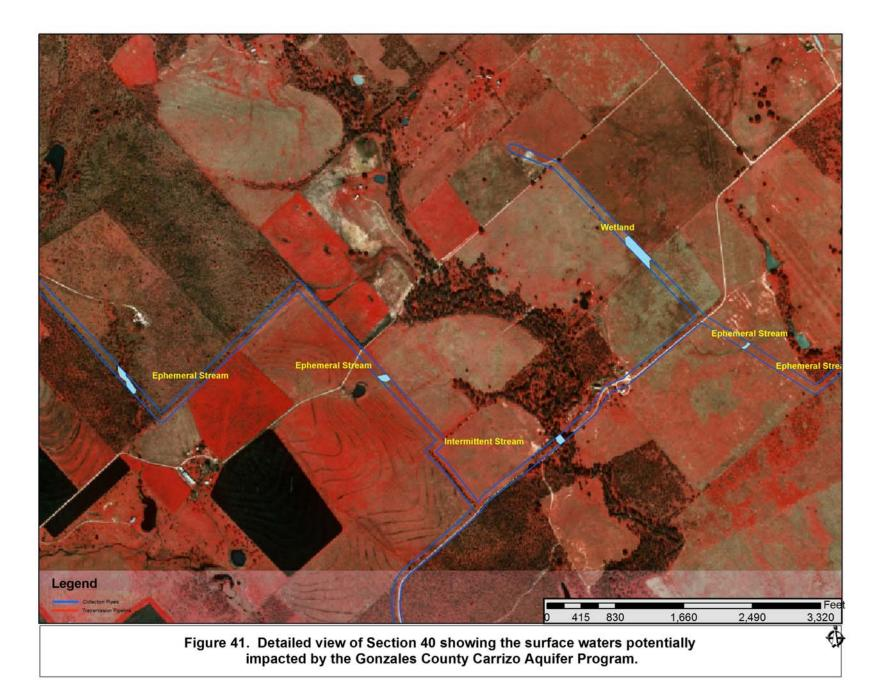


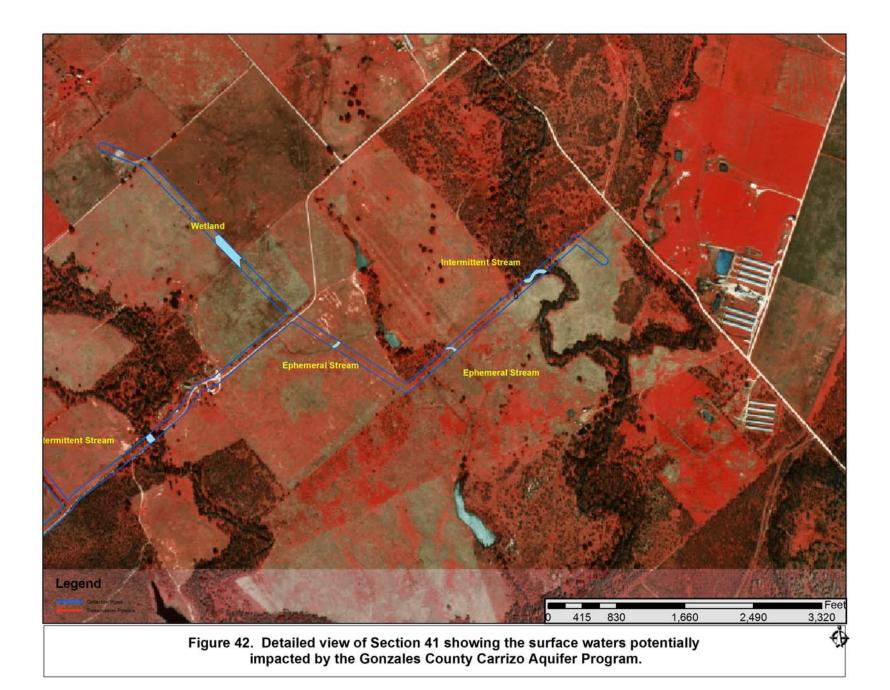




Preliminary Surface Water Assessment Report SAWS Well Field Project







Preliminary Surface Water Assessment Report SAWS Well Field Project

APPENDIX C

ENDANGERED SPECIES REPORT





ENDANGERED SPECIES REPORT

Property:

Gonzales County Well Field Gonzales County, TX Project # 17,370 Acres

Prepared For: Drash Consulting Engineers

Job #: 15284 / Date: 04/15/04

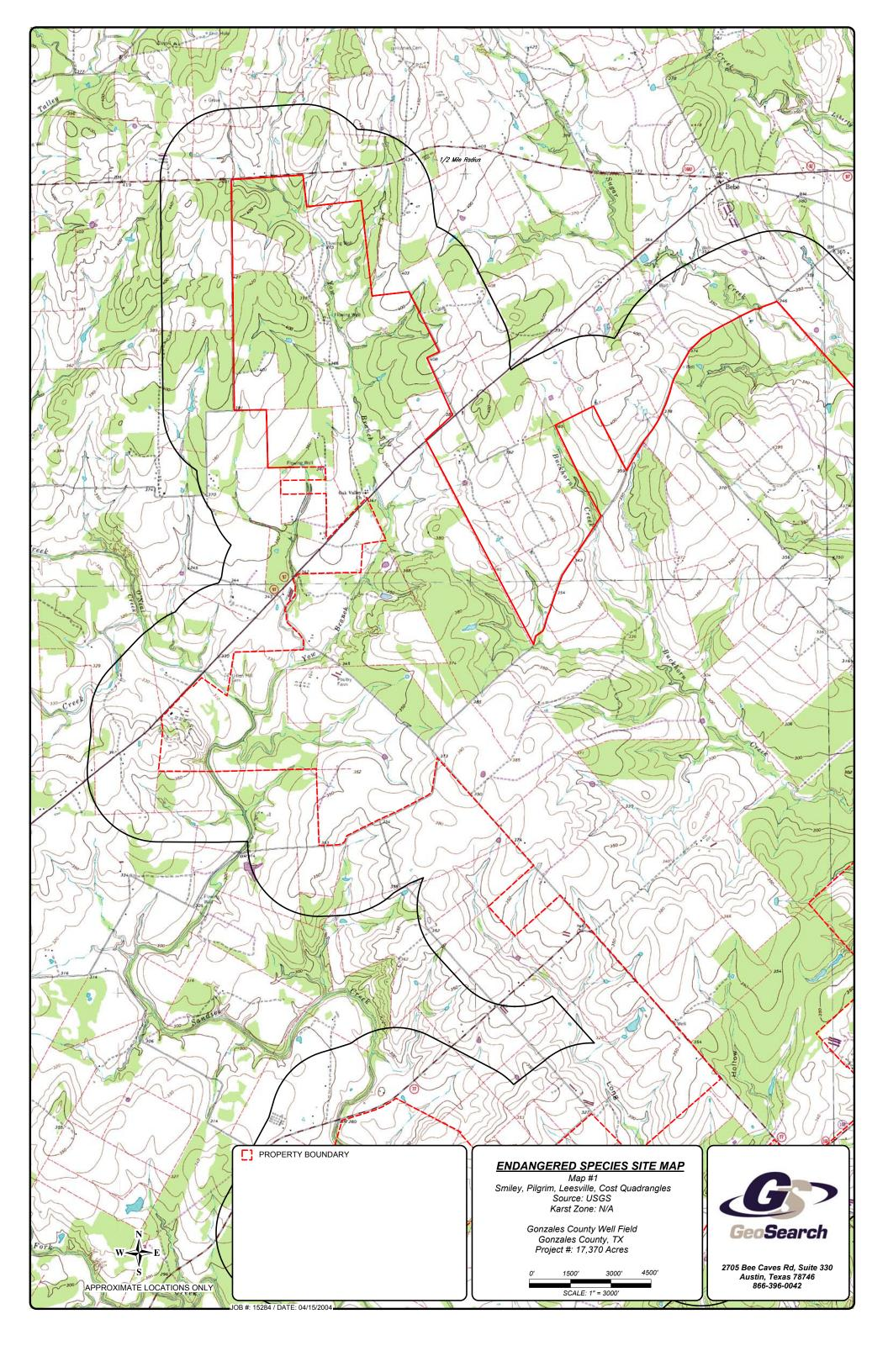
GeoSearch DATABASE FINDINGS SUMMARY

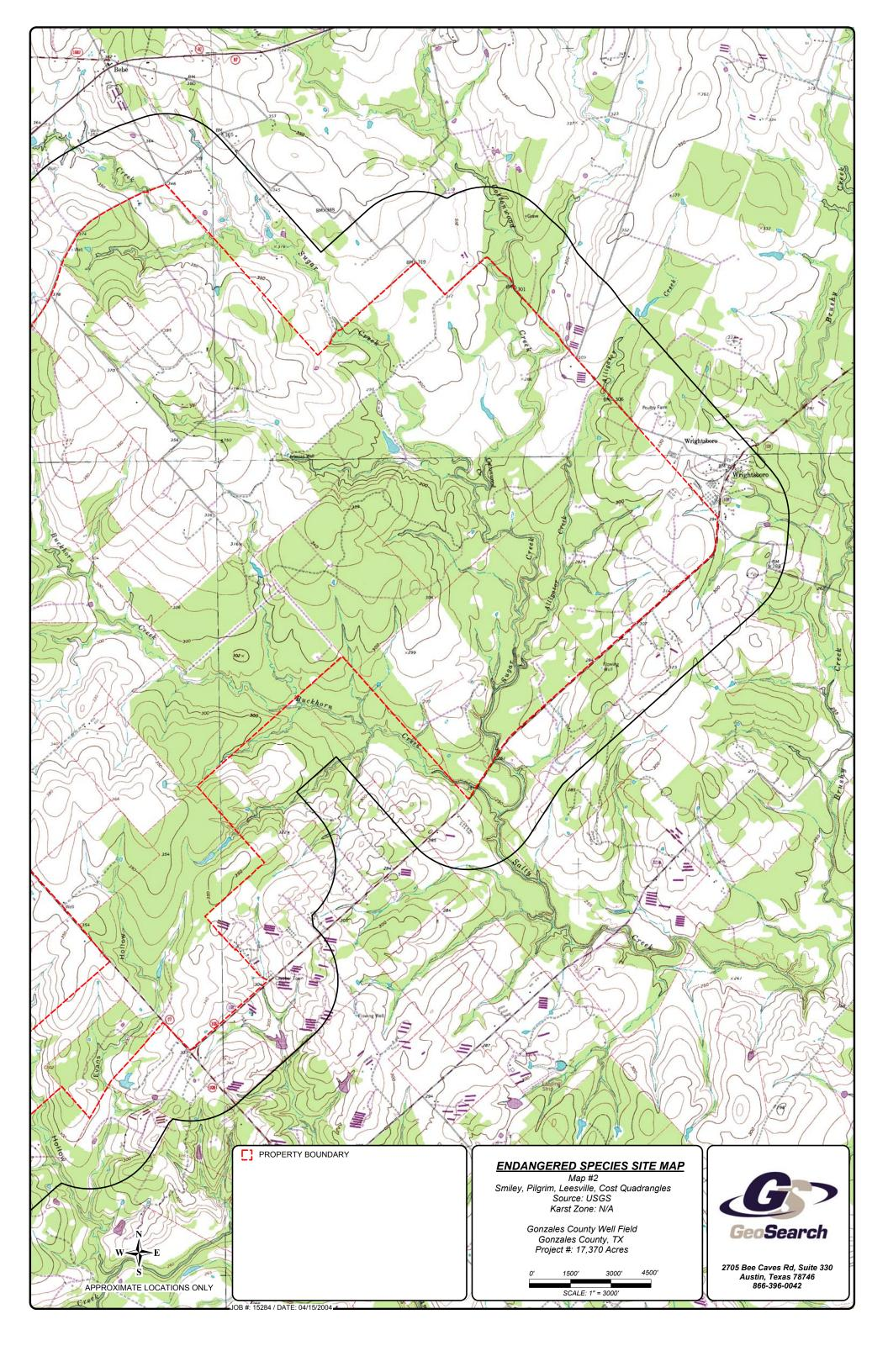
DATABASE	ACRONYM	LOCA- TABLE	UNLOCA- TABLE	SEARCH RADIUS
ENDANGERED SPECIES	ENDNGRDSP	0	0	0.500 mi
MANAGED AREAS	MNGDAREAS	0	0	0.500 mi

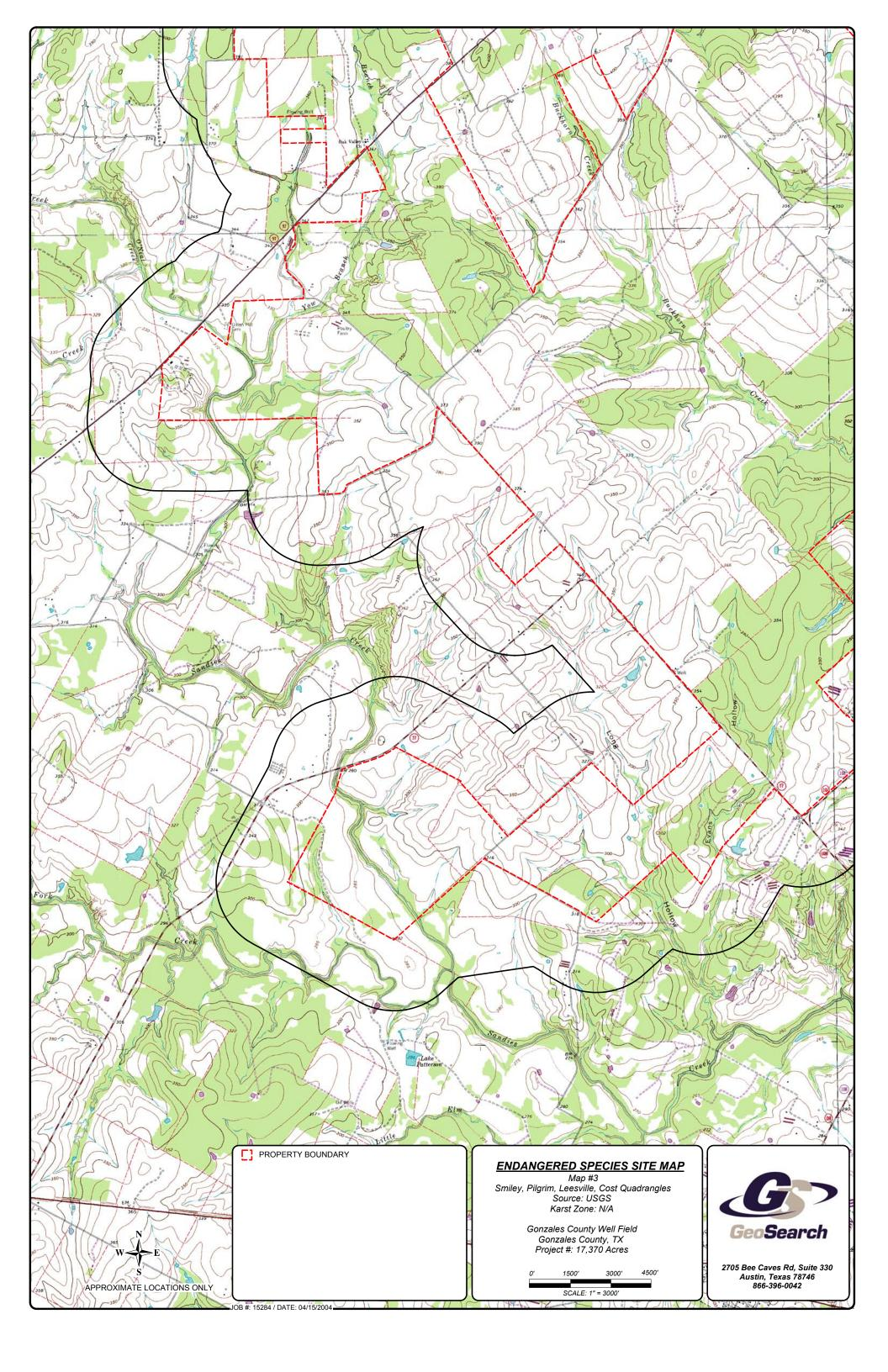
Disclaimer - The information provided in this report was obtained from a variety of public sources. GeoSearch cannot insure and makes no warranty or representation as to the accuracy, reliability, quality, errors occurring from data conversion or the customer's interpretation of this report. This report was made for the exclusive use by GeoSearch for its clients only. Therefore, this report may not contain sufficient information for other purposes or parties. GeoSearch and its partners, employees, officers and independent contractors cannot be held liable for actual, incidental, consequential, special or exemplary damages suffered by a customer resulting directly or indirectly from any information provided by GeoSearch.



2705 Bee Caves Rd, Suite 330 · Austin, Texas 78746 · phone: 1-866-396-0042 · fax: 512-472-9967







KARST ZONES

Zone 1:

Known to contain listed invertebrate karst species, and where speleogenetic, hydrologic or stratigraphic factors indicate continuity of the zone's karst and no restrictions to its fauna.

Zone 2:

High probability of containing suitable habitat for listed invertebrate karst species.

Zone 3:

Probably do not contain listed invertebrate karst species.

Zone 4:

Further research required but generally equivalent to Zone 3, although sections could be classified Zone 2 or Zone 5 as more information becomes available.

Zone 5:

Do not contain listed invertebrate karst species.

Not applicable (N/A):

Zone information is not available.

Zones defined by George Veni, Ph.D.

Endangered Species Protocol

GeoSearch has researched the Texas Biological and Conservation Data System (BCD) and topographic maps from the Texas Parks & Wildlife Diversity Branch for any special species and natural communities that are endangered, threatened, and/or critical documented in the BCD within the vicinity of the subject site. Although the Endangered Species Location Map displays a $\frac{1}{2}$ mile radius, GeoSearch researches the entire 7.5 minute quad(s) in which the site is located due to mapping precision. Any mapped species and/or natural communities that can possibly be located within a $\frac{1}{2}$ mile of the site are reported. Keep in mind that these species may or may not be located within the $\frac{1}{2}$ mile radius due to mapping precision. The information included in this report is based on the best public data currently available to Texas Parks and Wildlife Department regarding threatened, endangered, or otherwise sensitive species. However, this data does not include a representative inventory of rare resources in the state. The Texas Parks & Wildlife Department are responsible for maintaining and updating the maps and database. Although this report does not guarantee that there is a presence or lack of special species and/or natural communities within the area in review, it will provide information to help assist in avoiding harm to species that may occur on your site. Therefore, this report cannot replace the on-site evaluation from a qualified biologist. Attached with each report is a county listing of endangered or threatened species. The species on this list do not all share the same probability of occurrence within the county. Certain species on the list are migrants and may live in the county only part of the year and some may be historic or considered extirpated within a county. The list's sole purpose is to give a general overview of the rare species throughout the county. This report does not consist of a review of fish and wildlife impacts that might occur on the subject site, if an impact review of this type is needed please contact the Habitat Assessment Program of the Texas Parks & Wildlife Department.

Т

GONZALES COUNTY

	Federal	State
	Status	Status
*** BIRDS ***		
American Peregrine Falcon (Falco peregrinus anatum) - potential migrant; nests in	DL	Е
west Texas		
Arctic Peregrine Falcon (Falco peregrinus tundrius) - potential migrant	DL	Т
Bald Eagle (Haliaeetus leucocephalus) - found primarily near seacoasts, rivers, and	LT-	Т
large lakes; nests in tall trees or on cliffs near water; communally roosts,	PDL	
especially in winter; hunts live prey, scavenges, and pirates food from other birds		
Henslow's Sparrow (Ammodramus henslowii) – wintering individuals (not flocks)		
found in weedy fields or cut-over areas where lots of bunch grasses occur along		
with vines and brambles; a key component is bare ground for running/walking;		
likely to occur, but few records within this county		
Mountain Plover (Charadrius montanus) - shortgrass plains and plowed fields (bare,		
dirt fields); primarily insectivorous; winter resident in this area		
Whooping Crane (Grus americana) - potential migrant; winters in and around	LE	Е
Aransas National Wildlife Refuge and migrates to Canada for breeding; only		
remaining natural breeding population of this species		
Wood Stork (Mycteria americana) - forages in prairie ponds, flooded pastures or		Т
fields, ditches, and other shallow standing water, including salt-water; usually		
roosts communally in tall snags, sometimes in association with other wading		
birds (i.e. active heronries); breeds in Mexico and birds move into Gulf States in		
search of mud flats and other wetlands, even those associated with forested		
areas; formerly nested in Texas, but no breeding records since 1960		

*** FISHES ***

- Blue Sucker (Cycleptus elongatus) usually inhabits channels and flowing pools with a moderate current; bottom type usually consists of exposed bedrock, perhaps in combination with hard clay, sand, and gravel; adults winter in deep pools and move upstream in spring to spawn on riffles
- Guadalupe Bass (Micropterus treculi) introduced in Nueces River system; endemic to perennial streams of the Edwards Plateau region

*** MAMMALS ***

- **Cave Myotis Bat (Myotis velifer)** roosts colonially in caves, rock crevices, old buildings, carports, under bridges, and even in abandoned Cliff Swallow (*Petrochelidon pyrrhonota*) nests; roosts in clusters of up to thousands of individuals; hibernates in limestone caves of Edwards Plateau and gypsum caves of Panhandle during winter; opportunistic insectivore
- Plains Spotted Skunk (Spilogale putorius interrupta) catholic in habitat; open fields, prairies, croplands, fence rows, farmyards, forest edges, and woodlands; prefers wooded, brushy areas and tallgrass prairie

*** MOLLUSKS ***

Palmetto Pill Snail (Euchemotrema leai cheatumi) – terrestrial snail with only one known population, from moist palmetto woodlands of Palmetto State Park; 1/4 - 3/8 inches long; distinguishable by a small ridge seen in the opening of the shell

Last Revision: 15 Jan 2004 Page 2 of 2

GOINZALES COUNT I, cont d	Federal Status	State Status
*** REPTILES ***		
Cagle's Map Turtle (Graptemys caglei) - endemic; Guadalupe River System; short stretches of shallow water with swift to moderate flow and gravel or cobble bottom, connected by deeper pools with a slower flow rate and a silt or mud bottom; gravel bar riffles and transition areas between riffles and pools especially important in providing insect prey items; nest on gently sloping sand banks within ca. 30 feet of water's edge	C1	Т
Keeled Earless Lizard (Holbrookia propinqua) – coastal dunes, barrier islands, and		
other sandy areas; eats insects and likely other small invertebrates; eggs laid		
underground March-September (most May-August)		
Texas Garter Snake (Thamnophis sirtalis annectens) - wet or moist microhabitats are conducive to the species occurrence, but is not necessarily restricted to them;		
hibernates underground or in or under surface cover; breeds March-August		
Texas Horned Lizard (Phrynosoma cornutum) - open, arid and semi-arid regions with sparse vegetation, including grass, cactus, scattered brush or scrubby trees; soil may vary in texture from sandy to rocky; burrows into soil, enters rodent burrows, or hides under rock when inactive; breeds March-September		Т
Timber/Canebrake Rattlesnake (Crotalus horridus) - swamps, floodplains, upland pine and deciduous woodlands, riparian zones, abandoned farmland; limestone bluffs, sandy soil or black clay; prefers dense ground cover, i.e. grapevines or palmetto		Т

*** VASCULAR PLANTS ***

Elmendorf's onion (Allium elmendorfii) – endemic; deep sands derived from Queen City and similar Eocene formations; flowering April-May

- Federally Listed Endangered/Threatened
- Federally Proposed Endangered/Threatened
- Federally Listed Endangered/Threatened by Similarity of Appearance
- Federal Candidate for Listing, Category 1; information supports proposing to list as Endangered/Threatened
- Federally Delisted/Proposed for Delisting
- Not Federally Listed
- State Listed Endangered/Threatened
- Rare, but with no regulatory listing status

Species appearing on these lists do not all share the same probability of occurrence. Some species are migrants or wintering residents only, or may be historic or considered extirpated.



<u>Notes for</u> <u>County Lists of</u> <u>Texas' Special Species</u>



The Texas Parks and Wildlife (TPWD) county lists include:

Vertebrates, Invertebrates, and Vascular Plants on the special species lists of the Texas Biological and Conservation Data System. These special species lists are comprised of all species, subspecies, and varieties that are federally listed; proposed to be federally listed; have federal candidate status; are state listed; or carry a global conservation status indicating a species is imperiled, very rare, or vulnerable to extirpation.

Colonial Waterbird Nesting Areas and Migratory Songbird Fallout Areas are contained on the county lists for coastal counties only.

The TPWD county lists **exclude**:

- Natural Plant Communities such as Little Bluestem-Indiangrass Series (native prairie remnant), Water Oak-Willow Oak Series (bottomland hardwood community), Saltgrass-Cordgrass Series (salt or brackish marsh), Sphagnum-Beakrush Series (seepage bog).
- **Other Significant Features** such as non-coastal bird rookeries, migratory bird information, bat roosts, bat caves, invertebrate caves, and prairie dog towns.

These lists will never be all inclusive for all rare species distributions. In order to keep the lists to a reasonable length, historic ranges for some state extirpated species, full historic distributions for some extant species, accidentals and irregularly appearing species, and portions of migratory routes for particular species are not included.

The **revised date** on each county list reflects the last date any changes or revisions were made for that county and reflects current listing statuses and taxonomy.

Species that appear on county lists do not all share the same probability of occurrence within a county. Some species are migrants or wintering residents only. Additionally, a few species may be historic or considered extirpated within a county. Species considered extirpated within the state are so flagged on each list.

This information is for your assistance only; due to continuing data updates, **please do not reprint or redistribute the information, instead refer all requesters to our office to obtain the most current information available.**



The Texas Biological and Conservation Data System



The Texas Biological and Conservation Data System (TXBCD), established in 1983, is the Department's most comprehensive source of information on rare, threatened, and endangered plants and animals, exemplary natural communities, and other significant features. Though it is not all-inclusive, the TXBCD is constantly updated, providing current or additional information on statewide status and locations of these unique elements of natural diversity.

The TXBCD gathers biological information from museum and herbarium collection records, peer reviewed publications, experts in the scientific community, organizations, qualified individuals, and onsite field surveys conducted by TPWD staff on public lands or private lands with written permission. TPWD staff botanists, zoologists, and ecologists perform field surveys to locate and verify specific occurrences of high-priority biological elements and collect accurate information on their condition, quality, and management needs.

The TXBCD can be used to help evaluate the environmental impacts of routing and siting options for development projects. It also assists in impact assessment, environmental review, and permit review.

Given the small proportion of public versus private land in Texas, the TXBCD does not include a representative inventory of rare resources in the state. Although it is based on the best data <u>available</u> to TPWD regarding rare species, these data cannot provide a definitive statement as to the presence, absence, or condition of special species, natural communities, or other significant features in any area. Nor can these data substitute for on-site evaluation by qualified biologists. The TXBCD information is intended to assist the user in avoiding harm to species that may occur.

Please use the following citation to credit the TXBCD as the source for this county level information:

Texas Biological and Conservation Data System. Texas Parks and Wildlife, Wildlife Diversity Branch. County Lists of Texas' Special Species. [county name(s) and revised date(s)].

For information on obtaining a project review form or a site-specific review of a project area for rare species, and for updated county lists, please call (512) 912-7011.

APPENDIX D

OIL AND GAS DATABASE REVIEW





OIL/GAS REPORT

Property:

Gonzales County Well Field Gonzales County, TX Project # 17,370 Acres

Prepared For: Drash Consulting Engineers

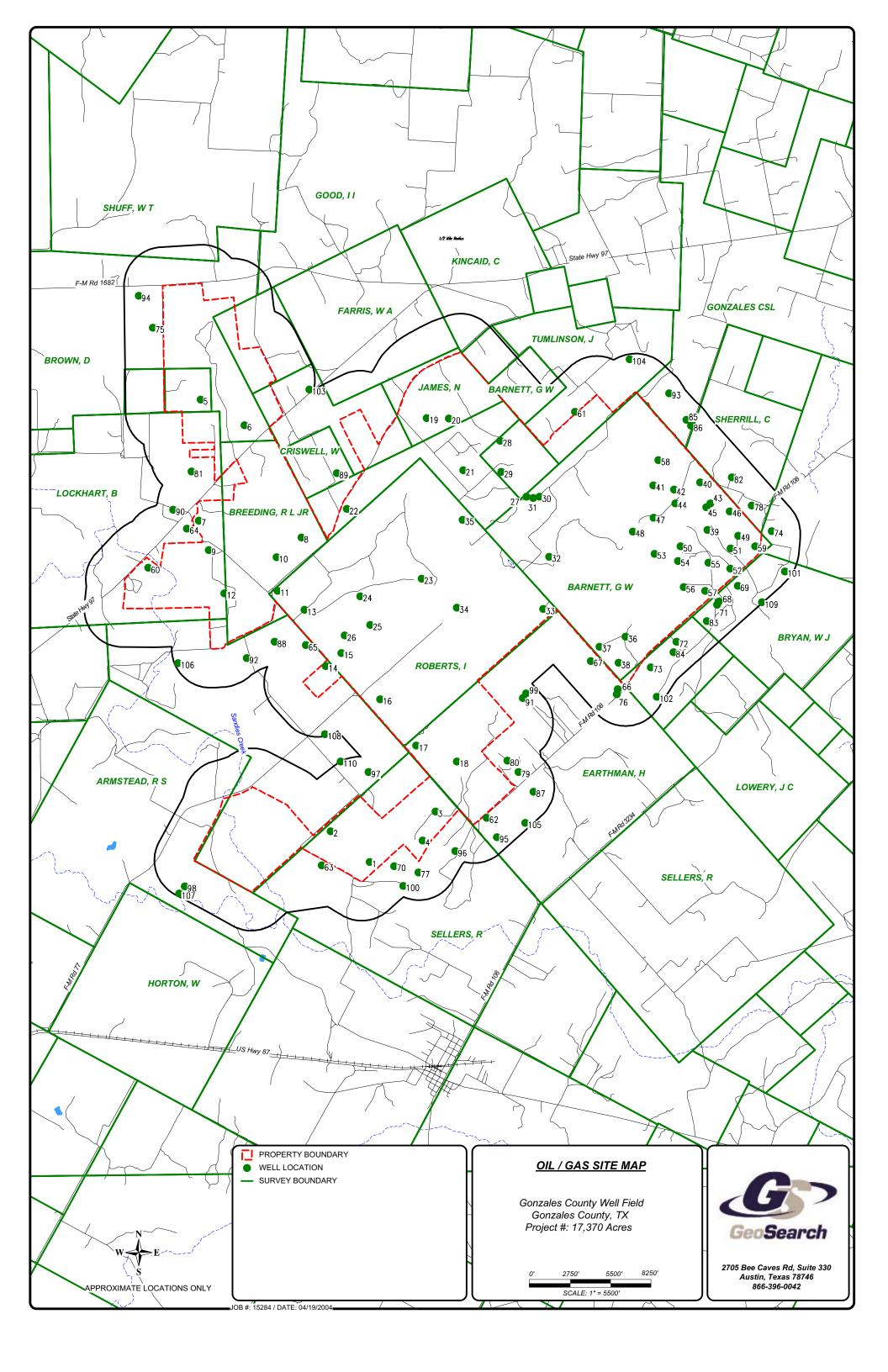
Job #: 15284 / Date: 04/19/04

GeoSearch database findings summary

DATABASE	ACRONYM	LOCA- TABLE	UNLOCA- TABLE	SEARCH RADIUS
STATE	00	440	0	0 E00 mi
OIL / GAS	OG	110	0	0.500 mi

Disclaimer - The information provided in this report was obtained from a variety of public sources. GeoSearch cannot insure and makes no warranty or representation as to the accuracy, reliability, quality, errors occurring from data conversion or the customer's interpretation of this report. This report was made for the exclusive use by GeoSearch for its clients only. Therefore, this report may not contain sufficient information for other purposes or parties. GeoSearch and its partners, employees, officers and independent contractors cannot be held liable for actual, incidental, consequential, special or exemplary damages suffered by a customer resulting directly or indirectly from any information provided by GeoSearch.





GeoSearch

OIL/GAS SUMMARY

MAP ID#:	API #: OPERATOR:		#: OPERATOR: LEASE NAME:		TOTAL DEPTH:	
1	177	NOT REPORTED	NOT REPORTED	1	NOT REPORTED	
2	17730926	MODERN DRILLING, INC.	MODERN DRILLING, INC. BARNETT		7581.00	
3	17730666	BLANCO OIL CO.	ROBINSON	1	7271.00	
4	17730741	BLANCO OIL CO.	ROBINSON	2	7340.00	
5	17731849	SHIDLER, MARK L., INC.	COOK, L.D.	1	8235.00	
6	17731147	ZENITH EXPLORATION CO., INC.	NOT REPORTED	1	5983.00	
7	17731260	M W PRODUCTION CO.	LONG, BARBARA	1	0.00	
8	17730843	UNION PACIFIC RESOURCES COMPANY	BUNNY	1	6820.00	
9	17730900	CATLETT, E. G.	CARAWAY	1	7000.00	
10	177	NOT REPORTED	NOT REPORTED	1	NOT REPORTED	
11	177	NOT REPORTED	NOT REPORTED	1	NOT REPORTED	
12	17730644	EVERGREEN OIL CORPORATION	COOK, ELVIN	1	6300.00	
13	17730919	UNION PACIFIC RESOURCES COMPANY	BOULDIN	1B	7110.00	
14	17730716	CANTLEY, M. K.	COOK, L.D.	1	6710.00	
15	17730193	EHNOT ENGINEERING COMPANY	COOK, ELVIN	1	11004.00	
16	17730426	GLENCO OIL & GAS COMPANY	MANFORD, T. D. ESTATE	1	6887.00	
17	177	NOT REPORTED	NOT REPORTED	1A	NOT REPORTED	
18	17730774	UNION PACIFIC RESOURCES COMPANY	СООК	1	7447.00	
19	17731386	ACME PETROLEUM CO.	SEKULA UNIT	1	6466.00	
20	17730714	EVERGREEN OIL CORPORATION	WILLMAN	1	6620.00	
21	17730724	TIPPERARY OIL & GAS CORPORATION	WEFER	1	6730.00	
22	17731527	GINGER PETROLEUM COMPANY, INC.	BOULDIN #1	1	0.00	
23	17731075	FICUS CORPORATION, THE	BOULDIN, C.P.	1A	6777.00	
24	17731794	PONTIAC OIL, INC.	BOULDIN, COLLIS	1	9800.00	
25	17731391	EHNOT ENGINEERING COMPANY	СООК	1A	6700.00	
26	17731265	EHNOT ENGINEERING COMPANY	СООК	2	6690.00	





OIL/GAS SUMMARY

AP ID#:	API #:	OPERATOR:	LEASE NAME:	WELL #:	TOTAL DEPTH:
27	177	NOT REPORTED	NOT REPORTED	1	NOT REPORTED
28	17730825	UNION PACIFIC RESOURCES COMPANY	URCES RONNIE		6840.00
29	17730691	TIPPERARY OIL & GAS CORPORATION	LINDEMANN	1	6850.00
30	17730402	APACHE CORPORATION	TINSLEY, J. R.	2	0.00
31	17730393	APACHE CORPORATION	TINSLEY, J. R.	1	0.00
32	17730606	TIPPERARY OIL & GAS CORPORATION	TINSLEY	1	7140.00
33	17730792	TIPPERARY OIL & GAS CORPORATION	TINSLEY -A-	1	7200.00
34	17731829	UNION PACIFIC RESOURCES COMPANY	BOULDIN, COLLIS	2	0.00
35	17730708	CADDO ENERGY CO., INC.	FINK	1	6850.00
36	17730630	ROSS GAS AND OIL, LTD. CO.	BARNETT, W.L. ET AL	3	7470.00
37	17731142	DOBBS OIL & GAS INC.	BARNETT, W.L. ET AL -A-	1	7420.00
38	17730847	ROSS GAS AND OIL, LTD. CO.	BARNETT, W.L. ET AL	4	7583.00
39	17730557	BLANCO OIL CO.	HINTON, T.E.	1	7407.00
40	17730846	MARSHALL & WINSTON, INC.	HINTON -B- TR. I	2	7130.00
41	17731712	BURNETT, G.K.	SAMPLE BROS.	1	4500.00
42	17732034	PEDECO, INC.	HINTON	1	0.00
43	17730601	BLANCO OIL CO.	HINTON, T.E.	2	7374.00
44	17730689	BLANCO OIL CO.	HINTON "B"	1	7240.00
45	17730510	TIPPERARY OIL & GAS CORPORATION	BARNETT, W.L. ET AL	1	7365.00
46	17730549	TIPPERARY OIL & GAS CORPORATION	BARNETT, W.L. ET AL	2	7404.00
47	17730915	MARSHALL & WINSTON, INC.	HINTON-B- TR. 2	3	7225.00
48	17731017	MARSHALL & WINSTON, INC.	HINTON-B- TR. 3	4	7170.00
49	17730520	J.W. SERVICE COMPANY	GLEGHORN, MAYME	2	7400.00
50	17730996	MEXAMERICAN WELL SERVICE CORP.	GRIFFIN, G.G. ET AL	5	7297.00





OIL/GAS SUMMARY

MAP ID#:	API #:	API #: OPERATOR: LEASE NAME		WELL #:	TOTAL DEPTH:
51	177	NOT REPORTED	NOT REPORTED	1	NOT REPORTED
52	17730497	J & S OPERATING	GLEGHORN, MAYME	1	7493.00
53	17731016	MARSHALL & WINSTON, INC.	GRIFFIN, G.G. ET AL	6	0.00
54	17731015	MEXAMERICAN WELL SERVICE CORP.	GRIFFIN, G.G. ET AL	4	7405.00
55	17730487	MEXAMERICAN WELL SERVICE CORP.	GRIFFIN, G.G. ET AL	2	7435.00
56	17731018	MEXAMERICAN WELL SERVICE CORP.	GRIFFIN, G.G. ET AL	3	7450.00
57	17730431	MEXAMERICAN WELL SERVICE CORP.	GRIFFIN, G.G. ET AL	1	7480.00
58	17730614	DOMINION MINERALS CORPORATION	CHUBBY BROILERS, INC.	1	7100.00
59	17730185	BLANCO OIL CO.	BARNETT ETAL	1	7458.00
60	17731361	TRANSCONTINENTAL OIL CORPORATION	COOK, L.D38-	1	6282.00
61	17730857	TIPPERARY OIL & GAS CORPORATION	BUSH	1	6858.00
62	177	NOT REPORTED	NOT REPORTED	1	NOT REPORTED
63	17730168	MEXAMERICAN WELL SERVICE CORP.	CHANDLER, BYRON	1	7091.00
64	17730212	CHALLENGER OIL INC	COLWELL, DOYLE	1	5935.00
65	17730462	UNION DOMINION OIL CORPORATION	COOK, ELVIN	1	8782.00
66	17730551	GEO-GRAPHIC PRODUCTION, INC.	KIFER, ROZELLA	1	7770.00
67	177	NOT REPORTED	NOT REPORTED	1	NOT REPORTED
68	17730561	MODERN EXPLORATION, INC.	KIFER	1	7631.00
69	17730522	DEE-JAY EXPLORATION COMPANY	KIFER, L.H.	1	7523.00
70	17731118	SANTA FE MINERALS, INC.	BYRON UNIT	2	7470.00
71	177	NOT REPORTED	NOT REPORTED	1	NOT REPORTED
72	17730655	L & L PIPE & SUPPLY INC.	LOWRY, RUBY	1	7704.00
73	17730457	MGF OIL CORPORATION	BREMER, C.W.	1	7540.00
74	17730536	H.D.C. VENTURES, INC.	DAWE "A" UNIT	1	7407.00



GeoSearch

OIL/GAS SUMMARY

MAP ID#:	API #: OPERATOR:		PI #: OPERATOR: LEASE NAME:		TOTAL DEPTH:	
75	17731376	GREENBRIAR CORP., THE	BROWN, WM. BREWSTER	1	0.00	
76	17731724	WILBANKS, BRUCE A. COMPANY	ANKS, BRUCE A. COMPANY KIFER		4900.00	
77	17730823	RATEX ENERGY INC.	BUNDICK, J.B.	1	7250.00	
78	17730785	NOT REPORTED	NOT REPORTED	1B	NOT REPORTED	
79	17730990	GEO-GRAPHIC PRODUCTION, INC.	SHEFFIELD UNIT	1	7531.00	
80	17731002	ONE MADISON ENERGY, INC.	PARKER, MARY ET AL	1	7416.00	
81	17730927	CORYELL PETROLEUM COMPANY	BARTZ-MANNING OIL UNIT	1	5732.00	
82	17730579	EVERGREEN OIL CORPORATION	LAURENCE	1	7443.00	
83	177	NOT REPORTED	NOT REPORTED	2	NOT REPORTED	
84	177	NOT REPORTED	NOT REPORTED	1	NOT REPORTED	
85	17731021	DOMINION MINERALS CORPORATION	KENNY B	1	7800.00	
86	177	NOT REPORTED	NOT REPORTED	1	NOT REPORTED	
87	17731167	WILSON, BILLY R.	SAMPLE, HORACE UNIT	2	7547.00	
88	17731393	UNION DOMINION OIL CORPORATION	СООК	2	0.00	
89	17731975	SEGURO WELL SERVICE, INC.	ROWELL-BRADLEY UNIT	1	10785.00	
90	17730921	CATLETT, E. G.	NOT REPORTED	1	5811.00	
91	17730657	ANTICOE OIL & DEVELOPMENT CO.	WILLIAMS	1	7585.00	
92	17731813	SANTA FE ENERGY OPER. PART., LP	COOK, ELVIN	1	10200.00	
93	17730817	AOP OPERATING CORPORATION	GILLETTE	2	6945.00	
94	17731533	HAGEN-GREENBRIAR EXPL. CORP.	BROWN, WM. BREWSTER	1	9362.00	
95	17730966	DOMINION MINERALS CORPORATION	SAMPLE UNIT	1	7600.00	
96	17731146	HIGHLANDS OPERATING COMPANY,INC.	POLAN	1	7510.00	
97	17731805	PONTIAC OIL, INC.	CRUNK-CASKEY UNIT	1	10455.00	
98	177	NOT REPORTED	NOT REPORTED	1	NOT REPORTED	
99	177	NOT REPORTED	NOT REPORTED	1	NOT REPORTED	
100	17730705	SANTA FE MINERALS, INC.	BYRON UNIT	1	7381.00	





OIL/GAS SUMMARY

MAP ID#:	API #:	OPERATOR:	LEASE NAME:	WELL #:	TOTAL DEPTH:
101	17730447	DOMINION MINERALS CORPORATION	KIFER, ROZELLA	1	7654.00
102	17730609	MODERN EXPLORATION, INC.	KIFER -A-	1	7654.00
103	17730707	EVERGREEN OIL CORPORATION	BOOTHE, JAMES LEE	1	6405.00
104	17730815	L & L PIPE & SUPPLY INC.	KNANDEL, JAMES	1	6783.00
105	17731346	WILSON, BILLY R.	CARL SAMPLE UNIT	3	7614.00
106	17731224	BKL WELL SERVICE	SHEFFIELD	1	6212.00
107	177	NOT REPORTED	NOT REPORTED	1	NOT REPORTED
108	17730681	HMX INVESTMENTS, INC.	CRUNK	1	6787.00
109	17730589	MODERN EXPLORATION, INC.	KIEFER, MRS. L. A.	1	7790.00
110	17730210	2-C OIL CO., INC.	CASKEY, EMMETT	1	6876.00



API #:177LAT:29.3082LONG:-97.6515WELL #:1WELL TYPE:DRY HOLEOPERATOR:NOT REPORTEDLEASENAME:NOT REPORTEDTOTAL DEPTH:NOT REPORTEDCOMPLETION DATE:NOT REPORTEDPLUG DATENOT REPORTEDWELL LOCATION SOURCE:RRC HARDCOPY MAP

MAPID# 2

 API #:
 17730926
 LAT:
 29.3140
 LONG:
 -97.6597

 WELL #:
 1
 WELL TYPE:
 PLUGGED OIL WELL

 OPERATOR:
 MODERN DRILLING, INC.

 LEASENAME:
 BARNETT

 TOTAL DEPTH:
 7581.00

 COMPLETION DATE:
 06/03/1988

 PLUG DATE
 10/05/1994

 WELL LOCATION SOURCE:
 RRC HARDCOPY MAP

MAPID# 3

 API #:
 17730666
 LAT:
 29.3175
 LONG:
 -97.6372

 WELL #:
 1
 WELL TYPE:
 PLUGGED OIL WELL

 OPERATOR:
 BLANCO OIL CO.

 LEASENAME:
 ROBINSON

 TOTAL DEPTH:
 7271.00

 COMPLETION DATE:
 03/12/1981

 PLUG DATE
 11/22/1991

 WELL LOCATION SOURCE:
 OPERATOR REPORTED LOCATION

MAPID# 4

 API #:
 17730741
 LAT:
 29.3121
 LONG:
 -97.6400

 WELL #:
 2
 WELL TYPE:
 PLUGGED OIL WELL

 OPERATOR:
 BLANCO OIL CO.

 LEASENAME:
 ROBINSON

 TOTAL DEPTH:
 7340.00

 COMPLETION DATE:
 02/06/1982

 PLUG DATE
 12/01/1991

 WELL LOCATION SOURCE:
 RRC HARDCOPY MAP

MAPID# 5

 API #:
 17731849
 LAT:
 29.3952
 LONG:
 -97.6865

 WELL #:
 1
 WELL TYPE:
 OIL WELL

 OPERATOR:
 SHIDLER, MARK L., INC.

 LEASENAME:
 COOK, L.D.

 TOTAL DEPTH:
 8235.00

 COMPLETION DATE:
 00/00/0000

 PLUG DATE
 00/00/0000

 WELL LOCATION SOURCE:
 OPERATOR REPORTED LOCATION



 API #:
 17731147
 LAT:
 29.3903
 LONG:
 -97.6771

 WELL #:
 1
 WELL TYPE:
 DRY HOLE

 OPERATOR:
 ZENITH EXPLORATION CO., INC.

 LEASENAME:
 NOT REPORTED

 TOTAL DEPTH:
 5983.00

 COMPLETION DATE:
 00/00/0000

 PLUG DATE
 01/18/1982

 WELL LOCATION SOURCE:
 RRC HARDCOPY MAP

MAPID# 7

 API #:
 17731260
 LAT:
 29.3725
 LONG:
 -97.6872

 WELL #:
 1
 WELL TYPE:
 CANCELED LOCATION

 OPERATOR:
 M W PRODUCTION CO.

 LEASENAME:
 LONG, BARBARA

 TOTAL DEPTH:
 0.00

 COMPLETION DATE:
 00/00/0000

 PLUG DATE
 00/00/0000

 WELL LOCATION SOURCE:
 RRC HARDCOPY MAP

MAPID# 8

 API #:
 17730843
 LAT:
 29.3691
 LONG:
 -97.6652

 WELL #:
 1
 WELL TYPE:
 PLUGGED OIL WELL

 OPERATOR:
 UNION PACIFIC RESOURCES COMPANY

 LEASENAME:
 BUNNY

 TOTAL DEPTH:
 6820.00

 COMPLETION DATE:
 12/26/1981

 PLUG DATE
 11/26/1991

 WELL LOCATION SOURCE:
 RRC HARDCOPY MAP

MAPID# 9

 API #:
 17730900
 LAT:
 29.3670
 LONG:
 -97.6851

 WELL #:
 1
 WELL TYPE:
 PLUGGED OIL WELL

 OPERATOR:
 CATLETT, E. G.

 LEASENAME:
 CARAWAY

 TOTAL DEPTH:
 7000.00

 COMPLETION DATE:
 07/24/1981

 PLUG DATE
 08/10/1983

 WELL LOCATION SOURCE:
 RRC HARDCOPY MAP

MAPID# 10

API #:177LAT:29.3655LONG:-97.6706WELL #:1WELL TYPE:DRY HOLEOPERATOR:NOT REPORTEDLEASENAME:NOT REPORTEDTOTAL DEPTH:NOT REPORTEDCOMPLETION DATE:NOT REPORTEDPLUG DATENOT REPORTEDWELL LOCATION SOURCE:RRC HARDCOPY MAP



API #:177LAT:29.3592LONG:-97.6704WELL #:1WELL TYPE:DRY HOLEOPERATOR:NOT REPORTEDLEASENAME:NOT REPORTEDTOTAL DEPTH:NOT REPORTEDCOMPLETION DATE:NOT REPORTEDPLUG DATENOT REPORTEDWELL LOCATION SOURCE:RRC HARDCOPY MAP

MAPID# 12

 API #:
 17730644
 LAT:
 29.3589
 LONG:
 -97.6819

 WELL #:
 1
 WELL TYPE:
 PLUGGED OIL WELL

 OPERATOR:
 EVERGREEN OIL CORPORATION

 LEASENAME:
 COOK, ELVIN

 TOTAL DEPTH:
 6300.00

 COMPLETION DATE:
 01/01/1982

 PLUG DATE
 02/27/1989

 WELL LOCATION SOURCE:
 RRC HARDCOPY MAP

MAPID# 13

 API #:
 17730919
 LAT:
 29.3556
 LONG:
 -97.6647

 WELL #:
 1B
 WELL TYPE:
 PLUGGED OIL WELL

 OPERATOR:
 UNION PACIFIC RESOURCES COMPANY

 LEASENAME:
 BOULDIN

 TOTAL DEPTH:
 7110.00

 COMPLETION DATE:
 06/30/1981

 PLUG DATE
 11/15/1993

 WELL LOCATION SOURCE:
 RRC HARDCOPY MAP

MAPID# 14

 API #:
 17730716
 LAT:
 29.3450
 LONG:
 -97.6603

 WELL #:
 1
 WELL TYPE:
 PLUGGED OIL WELL

 OPERATOR:
 CANTLEY, M. K.

 LEASENAME:
 COOK, L.D.

 TOTAL DEPTH:
 6710.00

 COMPLETION DATE:
 03/22/1981

 PLUG DATE
 00/00/0000

 WELL LOCATION SOURCE:
 RRC HARDCOPY MAP

MAPID# 15

 API #:
 17730193
 LAT:
 29.3474
 LONG:
 -97.6570

 WELL #:
 1
 WELL TYPE:
 OIL WELL

 OPERATOR:
 EHNOT ENGINEERING COMPANY

 LEASENAME:
 COOK, ELVIN

 TOTAL DEPTH:
 11004.00

 COMPLETION DATE:
 02/12/1977

 PLUG DATE
 03/04/1992

 WELL LOCATION SOURCE:
 RRC HARDCOPY MAP



 API #:
 17730426
 LAT:
 29.3387
 LONG:
 -97.6488

 WELL #:
 1
 WELL TYPE:
 PLUGGED OIL WELL

 OPERATOR:
 GLENCO OIL & GAS COMPANY

 LEASENAME:
 MANFORD, T. D. ESTATE

 TOTAL DEPTH:
 6887.00

 COMPLETION DATE:
 01/20/1978

 PLUG DATE
 02/10/1991

 WELL LOCATION SOURCE:
 RRC HARDCOPY MAP

MAPID# 17

API #:177LAT:29.3298LONG:-97.6412WELL #:1AWELL TYPE:PERMITTED LOCATIONOPERATOR:NOT REPORTEDLEASENAME:NOT REPORTEDTOTAL DEPTH:NOT REPORTEDCOMPLETION DATE:NOT REPORTEDPLUG DATENOT REPORTEDWELL LOCATION SOURCE:RRC HARDCOPY MAP

MAPID# 18

 API #:
 17730774
 LAT:
 29.3268
 LONG:
 -97.6325

 WELL #:
 1
 WELL TYPE:
 PLUGGED OIL WELL

 OPERATOR:
 UNION PACIFIC RESOURCES COMPANY

 LEASENAME:
 COOK

 TOTAL DEPTH:
 7447.00

 COMPLETION DATE:
 10/16/1981

 PLUG DATE
 11/20/1991

 WELL LOCATION SOURCE:
 RRC HARDCOPY MAP

MAPID# 19

 API #:
 17731386
 LAT:
 29.3913
 LONG:
 -97.6381

 WELL #:
 1
 WELL TYPE:
 PLUGGED OIL WELL

 OPERATOR:
 ACME PETROLEUM CO.

 LEASENAME:
 SEKULA UNIT

 TOTAL DEPTH:
 6466.00

 COMPLETION DATE:
 02/24/1983

 PLUG DATE
 11/14/1984

 WELL LOCATION SOURCE:
 RRC HARDCOPY MAP

MAPID# 20

 API #:
 17730714
 LAT:
 29.3911
 LONG:
 -97.6334

 WELL #:
 1
 WELL TYPE:
 OIL WELL

 OPERATOR:
 EVERGREEN OIL CORPORATION

 LEASENAME:
 WILLMAN

 TOTAL DEPTH:
 6620.00

 COMPLETION DATE:
 02/02/1981

 PLUG DATE
 10/22/1981

 WELL LOCATION SOURCE:
 RRC HARDCOPY MAP



 API #:
 17730724
 LAT:
 29.3814
 LONG:
 -97.6305

 WELL #:
 1
 WELL TYPE:
 PLUGGED OIL WELL

 OPERATOR:
 TIPPERARY OIL & GAS CORPORATION

 LEASENAME:
 WEFER

 TOTAL DEPTH:
 6730.00

 COMPLETION DATE:
 03/11/1981

 PLUG DATE
 11/23/1983

 WELL LOCATION SOURCE:
 RRC HARDCOPY MAP

MAPID# 22

 API #:
 17731527
 LAT:
 29.3744
 LONG:
 -97.6555

 WELL #:
 1
 WELL TYPE:
 CANCELED LOCATION

 OPERATOR:
 GINGER PETROLEUM COMPANY, INC.

 LEASENAME:
 BOULDIN #1

 TOTAL DEPTH:
 0.00

 COMPLETION DATE:
 00/00/0000

 PLUG DATE
 00/00/0000

 WELL LOCATION SOURCE:
 RRC HARDCOPY MAP

MAPID# 23

 API #:
 17731075
 LAT:
 29.3612
 LONG:
 -97.6397

 WELL #:
 1A
 WELL TYPE:
 PLUGGED OIL WELL

 OPERATOR:
 FICUS CORPORATION, THE

 LEASENAME:
 BOULDIN, C.P.

 TOTAL DEPTH:
 6777.00

 COMPLETION DATE:
 03/21/1982

 PLUG DATE
 10/01/1998

 WELL LOCATION SOURCE:
 RRC HARDCOPY MAP

MAPID# 24

 API #:
 17731794
 LAT:
 29.3580
 LONG:
 -97.6528

 WELL #:
 1
 WELL TYPE:
 OIL WELL

 OPERATOR:
 PONTIAC OIL, INC.

 LEASENAME:
 BOULDIN, COLLIS

 TOTAL DEPTH:
 9800.00

 COMPLETION DATE:
 00/00/0000

 PLUG DATE
 00/00/0000

 WELL LOCATION SOURCE:
 OPERATOR REPORTED LOCATION

MAPID# 25

 API #:
 17731391
 LAT:
 29.3526
 LONG:
 -97.6507

 WELL #:
 1A
 WELL TYPE:
 PLUGGED OIL WELL

 OPERATOR:
 EHNOT ENGINEERING COMPANY

 LEASENAME:
 COOK

 TOTAL DEPTH:
 6700.00

 COMPLETION DATE:
 06/01/1983

 PLUG DATE
 03/14/1992

 WELL LOCATION SOURCE:
 RRC HARDCOPY MAP



 API #:
 17731265
 LAT:
 29.3507
 LONG:
 -97.6563

 WELL #:
 2
 WELL TYPE:
 PLUGGED OIL WELL

 OPERATOR:
 EHNOT ENGINEERING COMPANY

 LEASENAME:
 COOK

 TOTAL DEPTH:
 6690.00

 COMPLETION DATE:
 04/19/1982

 PLUG DATE
 03/12/1992

 WELL LOCATION SOURCE:
 RRC HARDCOPY MAP

MAPID# 27

API #:177LAT:29.3762LONG:-97.6170WELL #:1WELL TYPE:DRY HOLEOPERATOR:NOT REPORTEDLEASENAME:NOT REPORTEDTOTAL DEPTH:NOT REPORTEDCOMPLETION DATE:NOT REPORTEDPLUG DATENOT REPORTEDWELL LOCATION SOURCE:RRC HARDCOPY MAP

MAPID# 28

 API #:
 17730825
 LAT:
 29.3868
 LONG:
 -97.6225

 WELL #:
 1
 WELL TYPE:
 PLUGGED OIL WELL

 OPERATOR:
 UNION PACIFIC RESOURCES COMPANY

 LEASENAME:
 RONNIE

 TOTAL DEPTH:
 6840.00

 COMPLETION DATE:
 10/01/1981

 PLUG DATE
 12/04/1991

 WELL LOCATION SOURCE:
 RRC HARDCOPY MAP

MAPID# 29

 API #:
 17730691
 LAT:
 29.3810
 LONG:
 -97.6223

 WELL #:
 1
 WELL TYPE:
 PLUGGED OIL WELL

 OPERATOR:
 TIPPERARY OIL & GAS CORPORATION

 LEASENAME:
 LINDEMANN

 TOTAL DEPTH:
 6850.00

 COMPLETION DATE:
 12/13/1980

 PLUG DATE
 11/19/1983

 WELL LOCATION SOURCE:
 RRC HARDCOPY MAP

MAPID# 30

 API #:
 17730402
 LAT:
 29.3762
 LONG:
 -97.6142

 WELL #:
 2
 WELL TYPE:
 DRY HOLE

 OPERATOR:
 APACHE CORPORATION

 LEASENAME:
 TINSLEY, J. R.

 TOTAL DEPTH:
 0.00

 COMPLETION DATE:
 00/00/0000

 PLUG DATE
 00/00/0000

 WELL LOCATION SOURCE:
 RRC HARDCOPY MAP



 API #:
 17730393
 LAT:
 29.3760
 LONG:
 -97.6155

 WELL #:
 1
 WELL TYPE:
 DRY HOLE

 OPERATOR:
 APACHE CORPORATION

 LEASENAME:
 TINSLEY, J. R.

 TOTAL DEPTH:
 0.00

 COMPLETION DATE:
 00/00/0000

 PLUG DATE
 00/00/0000

 WELL LOCATION SOURCE:
 RRC HARDCOPY MAP

MAPID# 32

 API #:
 17730606
 LAT:
 29.3650
 LONG:
 -97.6123

 WELL #:
 1
 WELL TYPE:
 PLUGGED OIL WELL

 OPERATOR:
 TIPPERARY OIL & GAS CORPORATION

 LEASENAME:
 TINSLEY

 TOTAL DEPTH:
 7140.00

 COMPLETION DATE:
 10/03/1980

 PLUG DATE
 12/05/1986

 WELL LOCATION SOURCE:
 RRC HARDCOPY MAP

MAPID# 33

 API #:
 17730792
 LAT:
 29.3552
 LONG:
 -97.6137

 WELL #:
 1
 WELL TYPE:
 PLUGGED OIL/GAS WELL

 OPERATOR:
 TIPPERARY OIL & GAS CORPORATION

 LEASENAME:
 TINSLEY -A

 TOTAL DEPTH:
 7200.00

 COMPLETION DATE:
 03/10/1981

 PLUG DATE
 12/07/1986

 WELL LOCATION SOURCE:
 RRC HARDCOPY MAP

MAPID# 34

 API #:
 17731829
 LAT:
 29.3556
 LONG:
 -97.6321

 WELL #:
 2
 WELL TYPE:
 PERMITTED LOCATION

 OPERATOR:
 UNION PACIFIC RESOURCES COMPANY

 LEASENAME:
 BOULDIN, COLLIS

 TOTAL DEPTH:
 0.00

 COMPLETION DATE:
 00/00/0000

 PLUG DATE
 00/00/0000

 WELL LOCATION SOURCE:
 RRC HARDCOPY MAP

MAPID# 35

 API #:
 17730708
 LAT:
 29.3721
 LONG:
 -97.6307

 WELL #:
 1
 WELL TYPE:
 PLUGGED OIL WELL

 OPERATOR:
 CADDO ENERGY CO., INC.

 LEASENAME:
 FINK

 TOTAL DEPTH:
 6850.00

 COMPLETION DATE:
 01/10/1981

 PLUG DATE
 09/10/2003

 WELL LOCATION SOURCE:
 OPERATOR REPORTED LOCATION



 API #:
 17730630
 LAT:
 29.3498
 LONG:
 -97.5962

 WELL #:
 3
 WELL TYPE:
 OIL WELL

 OPERATOR:
 ROSS GAS AND OIL, LTD. CO.

 LEASENAME:
 BARNETT, W.L. ET AL

 TOTAL DEPTH:
 7470.00

 COMPLETION DATE:
 10/03/1980

 PLUG DATE
 00/00/0000

 WELL LOCATION SOURCE:
 RRC HARDCOPY MAP

MAPID# 37

 API #:
 17731142
 LAT:
 29.3480
 LONG:
 -97.6018

 WELL #:
 1
 WELL TYPE:
 PLUGGED OIL WELL

 OPERATOR:
 DOBBS OIL & GAS INC.

 LEASENAME:
 BARNETT, W.L. ET AL -A

 TOTAL DEPTH:
 7420.00

 COMPLETION DATE:
 04/19/1982

 PLUG DATE
 10/13/1998

 WELL LOCATION SOURCE:
 OPERATOR REPORTED LOCATION

MAPID# 38

 API #:
 17730847
 LAT:
 29.3449
 LONG:
 -97.5977

 WELL #:
 4
 WELL TYPE:
 OIL WELL

 OPERATOR:
 ROSS GAS AND OIL, LTD. CO.

 LEASENAME:
 BARNETT, W.L. ET AL

 TOTAL DEPTH:
 7583.00

 COMPLETION DATE:
 06/11/1981

 PLUG DATE
 00/00/0000

 WELL LOCATION SOURCE:
 RRC HARDCOPY MAP

MAPID# 39

 API #:
 17730557
 LAT:
 29.3697
 LONG:
 -97.5784

 WELL #:
 1
 WELL TYPE:
 PLUGGED OIL WELL

 OPERATOR:
 BLANCO OIL CO.

 LEASENAME:
 HINTON, T.E.

 TOTAL DEPTH:
 7407.00

 COMPLETION DATE:
 05/26/1980

 PLUG DATE
 11/13/1991

 WELL LOCATION SOURCE:
 RRC HARDCOPY MAP

MAPID# 40

 API #:
 17730846
 LAT:
 29.3786
 LONG:
 -97.5798

 WELL #:
 2
 WELL TYPE:
 PLUGGED OIL WELL

 OPERATOR:
 MARSHALL & WINSTON, INC.

 LEASENAME:
 HINTON -B- TR. I

 TOTAL DEPTH:
 7130.00

 COMPLETION DATE:
 06/05/1981

 PLUG DATE
 10/11/1983

 WELL LOCATION SOURCE:
 RRC HARDCOPY MAP



 API #:
 17731712
 LAT:
 29.3781
 LONG:
 -97.5898

 WELL #:
 1
 WELL TYPE:
 DRY HOLE

 OPERATOR:
 BURNETT, G.K.

 LEASENAME:
 SAMPLE BROS.

 TOTAL DEPTH:
 4500.00

 COMPLETION DATE:
 00/00/0000

 PLUG DATE
 06/08/1988

 WELL LOCATION SOURCE:
 RRC HARDCOPY MAP

MAPID# 42

 API #:
 17732034
 LAT:
 29.3773
 LONG:
 -97.5854

 WELL #:
 1
 WELL TYPE:
 PERMITTED LOCATION

 OPERATOR:
 PEDECO, INC.
 LEASENAME:
 HINTON

 TOTAL DEPTH:
 0.00
 COMPLETION DATE:
 00/00/0000

 PLUG DATE
 00/00/0000
 WELL LOCATION SOURCE:
 OPERATOR REPORTED LOCATION

MAPID# 43

 API #:
 17730601
 LAT:
 29.3746
 LONG:
 -97.5777

 WELL #:
 2
 WELL TYPE:
 PLUGGED OIL WELL

 OPERATOR:
 BLANCO OIL CO.

 LEASENAME:
 HINTON, T.E.

 TOTAL DEPTH:
 7374.00

 COMPLETION DATE:
 09/30/1980

 PLUG DATE
 10/17/1983

 WELL LOCATION SOURCE:
 RRC HARDCOPY MAP

MAPID# 44

 API #:
 17730689
 LAT:
 29.3747
 LONG:
 -97.5852

 WELL #:
 1
 WELL TYPE:
 PLUGGED OIL WELL

 OPERATOR:
 BLANCO OIL CO.

 LEASENAME:
 HINTON "B"

 TOTAL DEPTH:
 7240.00

 COMPLETION DATE:
 02/19/1981

 PLUG DATE
 11/05/1991

 WELL LOCATION SOURCE:
 RRC HARDCOPY MAP

MAPID# 45

 API #:
 17730510
 LAT:
 29.3739
 LONG:
 -97.5786

 WELL #:
 1
 WELL TYPE:
 PLUGGED OIL WELL

 OPERATOR:
 TIPPERARY OIL & GAS CORPORATION

 LEASENAME:
 BARNETT, W.L. ET AL

 TOTAL DEPTH:
 7365.00

 COMPLETION DATE:
 11/01/1979

 PLUG DATE
 00/00/0000

 WELL LOCATION SOURCE:
 RRC HARDCOPY MAP



 API #:
 17730549
 LAT:
 29.3731
 LONG:
 -97.5736

 WELL #:
 2
 WELL TYPE:
 PLUGGED OIL WELL

 OPERATOR:
 TIPPERARY OIL & GAS CORPORATION

 LEASENAME:
 BARNETT, W.L. ET AL

 TOTAL DEPTH:
 7404.00

 COMPLETION DATE:
 05/05/1980

 PLUG DATE
 00/00/0000

 WELL LOCATION SOURCE:
 RRC HARDCOPY MAP

MAPID# 47

 API #:
 17730915
 LAT:
 29.3720
 LONG:
 -97.5899

 WELL #:
 3
 WELL TYPE:
 PLUGGED OIL WELL

 OPERATOR:
 MARSHALL & WINSTON, INC.

 LEASENAME:
 HINTON-B- TR. 2

 TOTAL DEPTH:
 7225.00

 COMPLETION DATE:
 11/04/1981

 PLUG DATE
 10/05/1983

 WELL LOCATION SOURCE:
 RRC HARDCOPY MAP

MAPID# 48

 API #:
 17731017
 LAT:
 29.3695
 LONG:
 -97.5943

 WELL #:
 4
 WELL TYPE:
 PLUGGED OIL WELL

 OPERATOR:
 MARSHALL & WINSTON, INC.

 LEASENAME:
 HINTON-B- TR. 3

 TOTAL DEPTH:
 7170.00

 COMPLETION DATE:
 11/04/1981

 PLUG DATE
 09/23/1983

 WELL LOCATION SOURCE:
 RRC HARDCOPY MAP

MAPID# 49

 API #:
 17730520
 LAT:
 29.3685
 LONG:
 -97.5718

 WELL #:
 2
 WELL TYPE:
 PLUGGED OIL WELL

 OPERATOR:
 J.W. SERVICE COMPANY

 LEASENAME:
 GLEGHORN, MAYME

 TOTAL DEPTH:
 7400.00

 COMPLETION DATE:
 02/11/1980

 PLUG DATE
 05/15/1998

 WELL LOCATION SOURCE:
 RRC HARDCOPY MAP

MAPID# 50

 API #:
 17730996
 LAT:
 29.3666
 LONG:
 -97.5842

 WELL #:
 5
 WELL TYPE:
 OIL WELL

 OPERATOR:
 MEXAMERICAN WELL SERVICE CORP.

 LEASENAME:
 GRIFFIN, G.G. ET AL

 TOTAL DEPTH:
 7297.00

 COMPLETION DATE:
 08/28/1981

 PLUG DATE
 00/00/0000

 WELL LOCATION SOURCE:
 RRC HARDCOPY MAP



API #:177LAT:29.3661LONG:-97.5735WELL #:1WELL TYPE:OIL WELLOPERATOR:NOT REPORTEDLEASENAME:NOT REPORTEDTOTAL DEPTH:NOT REPORTEDCOMPLETION DATE:NOT REPORTEDPLUG DATENOT REPORTEDWELL LOCATION SOURCE:RRC HARDCOPY MAP

MAPID# 52

 API #:
 17730497
 LAT:
 29.3624
 LONG:
 -97.5736

 WELL #:
 1
 WELL TYPE:
 PLUGGED OIL WELL

 OPERATOR:
 J & S OPERATING

 LEASENAME:
 GLEGHORN, MAYME

 TOTAL DEPTH:
 7493.00

 COMPLETION DATE:
 04/17/1980

 PLUG DATE
 10/25/1983

 WELL LOCATION SOURCE:
 RRC HARDCOPY MAP

MAPID# 53

 API #:
 17731016
 LAT:
 29.3653
 LONG:
 -97.5898

 WELL #:
 6
 WELL TYPE:
 CANCELED LOCATION

 OPERATOR:
 MARSHALL & WINSTON, INC.

 LEASENAME:
 GRIFFIN, G.G. ET AL

 TOTAL DEPTH:
 0.00

 COMPLETION DATE:
 00/00/0000

 PLUG DATE
 00/00/0000

 WELL LOCATION SOURCE:
 RRC HARDCOPY MAP

MAPID# 54

 API #:
 17731015
 LAT:
 29.3639
 LONG:
 -97.5847

 WELL #:
 4
 WELL TYPE:
 OIL WELL

 OPERATOR:
 MEXAMERICAN WELL SERVICE CORP.

 LEASENAME:
 GRIFFIN, G.G. ET AL

 TOTAL DEPTH:
 7405.00

 COMPLETION DATE:
 11/17/1981

 PLUG DATE
 00/00/0000

 WELL LOCATION SOURCE:
 RRC HARDCOPY MAP

MAPID# 55

 API #:
 17730487
 LAT:
 29.3635
 LONG:
 -97.5782

 WELL #:
 2
 WELL TYPE:
 PLUGGED OIL WELL

 OPERATOR:
 MEXAMERICAN WELL SERVICE CORP.

 LEASENAME:
 GRIFFIN, G.G. ET AL

 TOTAL DEPTH:
 7435.00

 COMPLETION DATE:
 11/01/1979

 PLUG DATE
 05/03/1996

 WELL LOCATION SOURCE:
 RRC HARDCOPY MAP



 API #:
 17731018
 LAT:
 29.3590
 LONG:
 -97.5836

 WELL #:
 3
 WELL TYPE:
 PLUGGED OIL WELL

 OPERATOR:
 MEXAMERICAN WELL SERVICE CORP.

 LEASENAME:
 GRIFFIN, G.G. ET AL

 TOTAL DEPTH:
 7450.00

 COMPLETION DATE:
 11/25/1981

 PLUG DATE
 04/26/1998

 WELL LOCATION SOURCE:
 RRC HARDCOPY MAP

MAPID# 57

 API #:
 17730431
 LAT:
 29.3582
 LONG:
 -97.5790

 WELL #:
 1
 WELL TYPE:
 OIL WELL

 OPERATOR:
 MEXAMERICAN WELL SERVICE CORP.

 LEASENAME:
 GRIFFIN, G.G. ET AL

 TOTAL DEPTH:
 7480.00

 COMPLETION DATE:
 11/01/1979

 PLUG DATE
 00/00/0000

 WELL LOCATION SOURCE:
 RRC HARDCOPY MAP

MAPID# 58

 API #:
 17730614
 LAT:
 29.3829
 LONG:
 -97.5887

 WELL #:
 1
 WELL TYPE:
 PLUGGED OIL WELL

 OPERATOR:
 DOMINION MINERALS CORPORATION

 LEASENAME:
 CHUBBY BROILERS, INC.

 TOTAL DEPTH:
 7100.00

 COMPLETION DATE:
 04/22/1989

 PLUG DATE
 03/14/1994

 WELL LOCATION SOURCE:
 RRC HARDCOPY MAP

MAPID# 59

 API #:
 17730185
 LAT:
 29.3665
 LONG:
 -97.5682

 WELL #:
 1
 WELL TYPE:
 PLUGGED OIL WELL

 OPERATOR:
 BLANCO OIL CO.

 LEASENAME:
 BARNETT ETAL

 TOTAL DEPTH:
 7458.00

 COMPLETION DATE:
 11/01/1979

 PLUG DATE
 11/18/1991

 WELL LOCATION SOURCE:
 RRC HARDCOPY MAP

MAPID# 60

 API #:
 17731361
 LAT:
 29.3638
 LONG:
 -97.6981

 WELL #:
 1
 WELL TYPE:
 PLUGGED OIL WELL

 OPERATOR:
 TRANSCONTINENTAL OIL CORPORATION

 LEASENAME:
 COOK, L.D. -38

 TOTAL DEPTH:
 6282.00

 COMPLETION DATE:
 05/15/1983

 PLUG DATE
 03/14/1984

 WELL LOCATION SOURCE:
 RRC HARDCOPY MAP



Distance from Property: 0.03 mi. NE

 API #:
 17730857
 LAT:
 29.3921
 LONG:
 -97.6064

 WELL #:
 1
 WELL TYPE:
 PLUGGED OIL WELL

 OPERATOR:
 TIPPERARY OIL & GAS CORPORATION

 LEASENAME:
 BUSH

 TOTAL DEPTH:
 6858.00

 COMPLETION DATE:
 04/01/1981

 PLUG DATE
 11/07/1985

 WELL LOCATION SOURCE:
 RRC HARDCOPY MAP

MAPID# 62

Distance from Property: 0.05 mi. S

API #:177LAT:29.3162LONG:-97.6263WELL #:1WELL TYPE:OIL WELLOPERATOR:NOT REPORTEDLEASENAME:NOT REPORTEDTOTAL DEPTH:NOT REPORTEDCOMPLETION DATE:NOT REPORTEDPLUG DATENOT REPORTEDWELL LOCATION SOURCE:RRC HARDCOPY MAP

MAPID# 63 Distance from Property: 0.07 mi. SW

 API #:
 17730168
 LAT:
 29.3077
 LONG:
 -97.6617

 WELL #:
 1
 WELL TYPE:
 PLUGGED OIL WELL

 OPERATOR:
 MEXAMERICAN WELL SERVICE CORP.

 LEASENAME:
 CHANDLER, BYRON

 TOTAL DEPTH:
 7091.00

 COMPLETION DATE:
 08/10/1989

 PLUG DATE
 05/28/1998

 WELL LOCATION SOURCE:
 RRC HARDCOPY MAP

MAPID# 64 Distance from Property: 0.08 mi. W

 API #:
 17730212
 LAT:
 29.3710
 LONG:
 -97.6897

 WELL #:
 1
 WELL TYPE:
 PLUGGED OIL WELL

 OPERATOR:
 CHALLENGER OIL INC

 LEASENAME:
 COLWELL, DOYLE

 TOTAL DEPTH:
 5935.00

 COMPLETION DATE:
 10/26/1976

 PLUG DATE
 09/02/2003

 WELL LOCATION SOURCE:
 RRC HARDCOPY MAP

MAPID# 65

Distance from Property: 0.09 mi. W

 API #:
 17730462
 LAT:
 29.3489
 LONG:
 -97.6645

 WELL #:
 1
 WELL TYPE:
 PLUGGED OIL WELL

 OPERATOR:
 UNION DOMINION OIL CORPORATION

 LEASENAME:
 COOK, ELVIN

 TOTAL DEPTH:
 8782.00

 COMPLETION DATE:
 06/12/1982

 PLUG DATE
 01/14/2002

 WELL LOCATION SOURCE:
 RRC HARDCOPY MAP



MAPID# 66 Distance from Property: 0.10 mi. SE

 API #:
 17730551
 LAT:
 29.3400
 LONG:
 -97.5980

 WELL #:
 1
 WELL TYPE:
 PLUGGED OIL WELL

 OPERATOR:
 GEO-GRAPHIC PRODUCTION, INC.

 LEASENAME:
 KIFER, ROZELLA

 TOTAL DEPTH:
 7770.00

 COMPLETION DATE:
 04/12/1980

 PLUG DATE
 09/09/1987

 WELL LOCATION SOURCE:
 RRC HARDCOPY MAP

MAPID# 67

Distance from Property: 0.11 mi. SE

API #:177LAT:29.3454LONG:-97.6037WELL #:1WELL TYPE:OIL WELLOPERATOR:NOT REPORTEDLEASENAME:NOT REPORTEDTOTAL DEPTH:NOT REPORTEDCOMPLETION DATE:NOT REPORTEDPLUG DATENOT REPORTEDWELL LOCATION SOURCE:RRC HARDCOPY MAP

MAPID# 68 Distance from Property: 0.12 mi. E

 API #:
 17730561
 LAT:
 29.3562
 LONG:
 -97.5761

 WELL #:
 1
 WELL TYPE:
 PLUGGED OIL WELL

 OPERATOR:
 MODERN EXPLORATION, INC.

 LEASENAME:
 KIFER

 TOTAL DEPTH:
 7631.00

 COMPLETION DATE:
 05/31/1980

 PLUG DATE
 03/26/1993

 WELL LOCATION SOURCE:
 RRC HARDCOPY MAP

MAPID# 69 Distance from Property: 0.13 mi. E

 API #:
 17730522
 LAT:
 29.3591
 LONG:
 -97.5721

 WELL #:
 1
 WELL TYPE:
 OIL WELL

 OPERATOR:
 DEE-JAY EXPLORATION COMPANY

 LEASENAME:
 KIFER, L.H.

 TOTAL DEPTH:
 7523.00

 COMPLETION DATE:
 03/21/1980

 PLUG DATE
 00/00/0000

 WELL LOCATION SOURCE:
 RRC HARDCOPY MAP

MAPID# 70

Distance from Property: 0.13 mi. S

 API #:
 17731118
 LAT:
 29.3074
 LONG:
 -97.6462

 WELL #:
 2
 WELL TYPE:
 PLUGGED OIL WELL

 OPERATOR:
 SANTA FE MINERALS, INC.

 LEASENAME:
 BYRON UNIT

 TOTAL DEPTH:
 7470.00

 COMPLETION DATE:
 12/05/1981

 PLUG DATE
 05/03/1984

 WELL LOCATION SOURCE:
 RRC HARDCOPY MAP



 API #:
 177
 LAT:
 29.3556
 LONG:
 -97.5765

 WELL #:
 1
 WELL TYPE:
 PERMITTED LOCATION

 OPERATOR:
 NOT REPORTED
 LEASENAME:
 NOT REPORTED

 TOTAL DEPTH:
 NOT REPORTED
 COMPLETION DATE:
 NOT REPORTED

 PLUG DATE
 NOT REPORTED
 WELL LOCATION SOURCE:
 RRC HARDCOPY MAP

MAPID# 72

Distance from Property: 0.14 mi. E

 API #:
 17730655
 LAT:
 29.3488
 LONG:
 -97.5853

 WELL #:
 1
 WELL TYPE:
 PLUGGED OIL WELL

 OPERATOR:
 L & L PIPE & SUPPLY INC.

 LEASENAME:
 LOWRY, RUBY

 TOTAL DEPTH:
 7704.00

 COMPLETION DATE:
 10/17/1981

 PLUG DATE
 07/18/1987

 WELL LOCATION SOURCE:
 RRC HARDCOPY MAP

MAPID# 73 Distance from Property: 0.14 mi. E

 API #:
 17730457
 LAT:
 29.3441
 LONG:
 -97.5908

 WELL #:
 1
 WELL TYPE:
 PLUGGED OIL WELL

 OPERATOR:
 MGF OIL CORPORATION

 LEASENAME:
 BREMER, C.W.

 TOTAL DEPTH:
 7540.00

 COMPLETION DATE:
 09/30/1978

 PLUG DATE
 09/11/1985

 WELL LOCATION SOURCE:
 RRC HARDCOPY MAP

MAPID# 74 Distance from Property: 0.14 mi. E

 API #:
 17730536
 LAT:
 29.3692
 LONG:
 -97.5647

 WELL #:
 1
 WELL TYPE:
 PLUGGED OIL WELL

 OPERATOR:
 H.D.C. VENTURES, INC.

 LEASENAME:
 DAWE "A" UNIT

 TOTAL DEPTH:
 7407.00

 COMPLETION DATE:
 03/01/1980

 PLUG DATE
 02/11/1986

 WELL LOCATION SOURCE:
 RRC HARDCOPY MAP

MAPID# 75

Distance from Property: 0.14 mi. NW

API #: 17731376 LAT: 29.4088 LONG: -97.6965 WELL TYPE: CANCELED LOCATION WELL #: 1 OPERATOR: GREENBRIAR CORP., THE LEASENAME: BROWN, WM. BREWSTER TOTAL DEPTH: 0.00 COMPLETION DATE: 00/00/0000 PLUG DATE 00/00/0000 WELL LOCATION SOURCE: RRC HARDCOPY MAP



OIL / GAS REPORT

MAPID# 76

Distance from Property: 0.15 mi. SE

 API #:
 17731724
 LAT:
 29.3390
 LONG:
 -97.5982

 WELL #:
 1
 WELL TYPE:
 DRY HOLE

 OPERATOR:
 WILBANKS, BRUCE A. COMPANY

 LEASENAME:
 KIFER

 TOTAL DEPTH:
 4900.00

 COMPLETION DATE:
 00/00/0000

 PLUG DATE
 11/07/1988

 WELL LOCATION SOURCE:
 RRC HARDCOPY MAP

MAPID# 77

Distance from Property: 0.15 mi. S

 API #:
 17730823
 LAT:
 29.3061
 LONG:
 -97.6411

 WELL #:
 1
 WELL TYPE:
 PLUGGED OIL WELL

 OPERATOR:
 RATEX ENERGY INC.

 LEASENAME:
 BUNDICK, J.B.

 TOTAL DEPTH:
 7250.00

 COMPLETION DATE:
 04/18/1981

 PLUG DATE
 08/05/1991

 WELL LOCATION SOURCE:
 OPERATOR REPORTED LOCATION

MAPID# 78 Distance from Property: 0.16 mi. E

API #: 17730785 LAT: 29.3741 LONG: -97.5688 WELL #: 1B WELL TYPE: PLUGGED OIL WELL OPERATOR: NOT REPORTED LEASENAME: NOT REPORTED TOTAL DEPTH: NOT REPORTED COMPLETION DATE: NOT REPORTED PLUG DATE NOT REPORTED WELL LOCATION SOURCE: RRC HARDCOPY MAP

MAPID# 79 Distance from Property: 0.17 mi. S

 API #:
 17730990
 LAT:
 29.3247
 LONG:
 -97.6194

 WELL #:
 1
 WELL TYPE:
 OIL WELL

 OPERATOR:
 GEO-GRAPHIC PRODUCTION, INC.

 LEASENAME:
 SHEFFIELD UNIT

 TOTAL DEPTH:
 7531.00

 COMPLETION DATE:
 07/22/1981

 PLUG DATE
 11/06/1986

 WELL LOCATION SOURCE:
 RRC HARDCOPY MAP

MAPID# 80

Distance from Property: 0.17 mi. S

 API #:
 17731002
 LAT:
 29.3269
 LONG:
 -97.6217

 WELL #:
 1
 WELL TYPE:
 OIL WELL

 OPERATOR:
 ONE MADISON ENERGY, INC.

 LEASENAME:
 PARKER, MARY ET AL

 TOTAL DEPTH:
 7416.00

 COMPLETION DATE:
 10/01/1981

 PLUG DATE
 00/00/0000

 WELL LOCATION SOURCE:
 RRC HARDCOPY MAP



MAPI	D# 81	Distance	from Prope	rty: 0.19 mi	. NW	
API #:	17730927	LAT:	29.3817	LONG:	-97.6886	
WELL #:	1		WELL T	YPE: PLUC	GED OIL WELL	
OPERAT	OR: CORYE		ROLEUM CO	MPANY		
LEASENA	AME: BART	Z-MANNI	NG OIL UNI	т		
TOTAL D	EPTH: 5732.	00				
COMPLE	TION DATE: 0	9/24/198	3			
PLUG DA	TE 02/20/1	984				
WELL LO	CATION SOUI	RCE: RI	RC HARDCO	OPY MAP		
MAPI	D# 82	Distance	from Prope	rty: 0.20 mi	. E	
API #:	17730579	LAT:	29.3794	LONG:	-97.5730	
WELL #:	1		WELL T	YPE: PLUC	GED OIL WELL	
OPERAT	OR: EVERG	REEN O	IL CORPOR	ATION		

OPERATOR: EVERGREEN OIL CORPORATION LEASENAME: LAURENCE TOTAL DEPTH: 7443.00 COMPLETION DATE: 09/01/1980 PLUG DATE 07/17/1987 WELL LOCATION SOURCE: RRC HARDCOPY MAP

MAPID# 83 Distance from Property: 0.20 mi. E

API #:177LAT:29.3526LONG:-97.5788WELL #:2WELL TYPE:PERMITTED LOCATIONOPERATOR:NOT REPORTEDLEASENAME:NOT REPORTEDTOTAL DEPTH:NOT REPORTEDCOMPLETION DATE:NOT REPORTEDPLUG DATENOT REPORTEDWELL LOCATION SOURCE:RRC HARDCOPY MAP

MAPID# 84 Distance from Property: 0.21 mi. E

API #:177LAT:29.3468LONG:-97.5860WELL #:1WELL TYPE:OIL WELLOPERATOR:NOT REPORTEDLEASENAME:NOT REPORTEDTOTAL DEPTH:NOT REPORTEDCOMPLETION DATE:NOT REPORTEDPLUG DATENOT REPORTEDWELL LOCATION SOURCE:RRC HARDCOPY MAP

MAPID# 85

Distance from Property: 0.25 mi. NE

 API #:
 17731021
 LAT:
 29.3903
 LONG:
 -97.5826

 WELL #:
 1
 WELL TYPE:
 PLUGGED OIL WELL

 OPERATOR:
 DOMINION MINERALS CORPORATION

 LEASENAME:
 KENNY B

 TOTAL DEPTH:
 7800.00

 COMPLETION DATE:
 03/03/1982

 PLUG DATE
 03/04/1991

 WELL LOCATION SOURCE:
 OPERATOR REPORTED LOCATION



 API #:
 177
 LAT:
 29.3892
 LONG:
 -97.5816

 WELL #:
 1
 WELL TYPE:
 PLUGGED OIL WELL

 OPERATOR:
 NOT REPORTED
 LEASENAME:
 NOT REPORTED

 TOTAL DEPTH:
 NOT REPORTED
 COMPLETION DATE:
 NOT REPORTED

 PLUG DATE
 NOT REPORTED
 WELL LOCATION SOURCE:
 RRC HARDCOPY MAP

MAPID# 87

Distance from Property: 0.25 mi. SE

 API #:
 17731167
 LAT:
 29.3210
 LONG:
 -97.6162

 WELL #:
 2
 WELL TYPE:
 PLUGGED OIL WELL

 OPERATOR:
 WILSON, BILLY R.

 LEASENAME:
 SAMPLE, HORACE UNIT

 TOTAL DEPTH:
 7547.00

 COMPLETION DATE:
 05/04/1982

 PLUG DATE
 03/29/1990

 WELL LOCATION SOURCE:
 RRC HARDCOPY MAP

MAPID# 88 Distance from Property: 0.27 mi. W

 API #:
 17731393
 LAT:
 29.3497
 LONG:
 -97.6712

 WELL #:
 2
 WELL TYPE:
 PERMITTED LOCATION

 OPERATOR:
 UNION DOMINION OIL CORPORATION

 LEASENAME:
 COOK

 TOTAL DEPTH:
 0.00

 COMPLETION DATE:
 00/00/0000

 PLUG DATE
 00/00/0000

 WELL LOCATION SOURCE:
 RRC HARDCOPY MAP

MAPID# 89 Distance from Property: 0.28 mi. NW

 API #:
 17731975
 LAT:
 29.3811
 LONG:
 -97.6575

 WELL #:
 1
 WELL TYPE:
 PLUGGED OIL WELL

 OPERATOR:
 SEGURO WELL SERVICE, INC.

 LEASENAME:
 ROWELL-BRADLEY UNIT

 TOTAL DEPTH:
 10785.00

 COMPLETION DATE:
 00/00/0000

 PLUG DATE
 00/00/0000

 WELL LOCATION SOURCE:
 OPERATOR REPORTED LOCATION

MAPID# 90

Distance from Property: 0.28 mi. W

 API #:
 17730921
 LAT:
 29.3746
 LONG:
 -97.6926

 WELL #:
 1
 WELL TYPE:
 DRY HOLE

 OPERATOR:
 CATLETT, E. G.

 LEASENAME:
 NOT REPORTED

 TOTAL DEPTH:
 5811.00

 COMPLETION DATE:
 00/00/0000

 PLUG DATE
 12/15/1981

 WELL LOCATION SOURCE:
 RRC HARDCOPY MAP



MAPID# 91 Distance from Property: 0.30 mi. SE

 API #:
 17730657
 LAT:
 29.3385
 LONG:
 -97.6183

 WELL #:
 1
 WELL TYPE:
 PLUGGED OIL WELL

 OPERATOR:
 ANTICOE OIL & DEVELOPMENT CO.

 LEASENAME:
 WILLIAMS

 TOTAL DEPTH:
 7585.00

 COMPLETION DATE:
 08/08/1981

 PLUG DATE
 04/04/1987

 WELL LOCATION SOURCE:
 RRC HARDCOPY MAP

MAPID# 92

Distance from Property: 0.30 mi. W

 API #:
 17731813
 LAT:
 29.3466
 LONG:
 -97.6772

 WELL #:
 1
 WELL TYPE:
 PLUGGED OIL WELL

 OPERATOR:
 SANTA FE ENERGY OPER. PART., LP

 LEASENAME:
 COOK, ELVIN

 TOTAL DEPTH:
 10200.00

 COMPLETION DATE:
 00/00/0000

 PLUG DATE
 00/00/0000

 WELL LOCATION SOURCE:
 OPERATOR REPORTED LOCATION

MAPID# 93 Distance from Property: 0.31 mi. NE

 API #:
 17730817
 LAT:
 29.3954
 LONG:
 -97.5862

 WELL #:
 2
 WELL TYPE:
 PLUGGED OIL WELL

 OPERATOR:
 AOP OPERATING CORPORATION

 LEASENAME:
 GILLETTE

 TOTAL DEPTH:
 6945.00

 COMPLETION DATE:
 04/10/1981

 PLUG DATE
 12/04/1985

 WELL LOCATION SOURCE:
 RRC HARDCOPY MAP

MAPID# 94 Distance from Property: 0.31 mi. NW

 API #:
 17731533
 LAT:
 29.4147
 LONG:
 -97.6994

 WELL #:
 1
 WELL TYPE:
 PLUGGED OIL WELL

 OPERATOR:
 HAGEN-GREENBRIAR EXPL. CORP.

 LEASENAME:
 BROWN, WM. BREWSTER

 TOTAL DEPTH:
 9362.00

 COMPLETION DATE:
 07/30/1984

 PLUG DATE
 02/28/1985

 WELL LOCATION SOURCE:
 RRC HARDCOPY MAP

MAPID# 95

Distance from Property: 0.33 mi. S

 API #:
 17730966
 LAT:
 29.3126
 LONG:
 -97.6242

 WELL #:
 1
 WELL TYPE:
 PLUGGED OIL WELL

 OPERATOR:
 DOMINION MINERALS CORPORATION

 LEASENAME:
 SAMPLE UNIT

 TOTAL DEPTH:
 7600.00

 COMPLETION DATE:
 06/09/1981

 PLUG DATE
 03/17/1994

 WELL LOCATION SOURCE:
 RRC HARDCOPY MAP



MAPID# 96		Distance from Property: 0.33 ml. S			
API #:	17731146	LAT:	29.3100	LONG:	-97.6331

WELL #:1WELL TYPE:PLUGGED OIL WELLOPERATOR:HIGHLANDS OPERATING COMPANY,INC.LEASENAME:POLANTOTAL DEPTH:7510.00COMPLETION DATE:01/25/1982PLUG DATE06/04/1986WELL LOCATION SOURCE:WELLBORE DISTANCES

MAPID# 97

Distance from Property: 0.34 mi. S

 API #:
 17731805
 LAT:
 29.3251
 LONG:
 -97.6515

 WELL #:
 1
 WELL TYPE:
 PLUGGED OIL WELL

 OPERATOR:
 PONTIAC OIL, INC.
 LEASENAME:
 CRUNK-CASKEY UNIT

 TOTAL DEPTH:
 10455.00
 COMPLETION DATE:
 00/00/0000

 PLUG DATE
 00/00/0000
 WELL LOCATION SOURCE:
 OPERATOR REPORTED LOCATION

MAPID# 98 Distance from Property: 0.36 mi. SW

API #:177LAT:29.3040LONG:-97.6910WELL #:1WELL TYPE:DRY HOLEOPERATOR:NOT REPORTEDLEASENAME:NOT REPORTEDTOTAL DEPTH:NOT REPORTEDCOMPLETION DATE:NOT REPORTEDPLUG DATENOT REPORTEDWELL LOCATION SOURCE:RRC HARDCOPY MAP

MAPID# 99 Distance from Property: 0.37 mi. SE

API #: 177 LAT: 29.3395 LONG: -97.6176 WELL #: 1 WELL TYPE: PERMITTED LOCATION OPERATOR: NOT REPORTED LEASENAME: NOT REPORTED TOTAL DEPTH: NOT REPORTED COMPLETION DATE: NOT REPORTED PLUG DATE NOT REPORTED WELL LOCATION SOURCE: RRC HARDCOPY MAP

MAPID# 100

Distance from Property: 0.38 mi. S

 API #:
 17730705
 LAT:
 29.3036
 LONG:
 -97.6443

 WELL #:
 1
 WELL TYPE:
 PLUGGED OIL WELL

 OPERATOR:
 SANTA FE MINERALS, INC.

 LEASENAME:
 BYRON UNIT

 TOTAL DEPTH:
 7381.00

 COMPLETION DATE:
 12/20/1980

 PLUG DATE
 00/00/0000

 WELL LOCATION SOURCE:
 WELLBORE DISTANCES



MAPID# 101 Dis

Distance from Property: 0.41 mi. E

 API #:
 17730447
 LAT:
 29.3617
 LONG:
 -97.5619

 WELL #:
 1
 WELL TYPE:
 OIL WELL

 OPERATOR:
 DOMINION MINERALS CORPORATION

 LEASENAME:
 KIFER, ROZELLA

 TOTAL DEPTH:
 7654.00

 COMPLETION DATE:
 05/09/1978

 PLUG DATE
 00/00/0000

 WELL LOCATION SOURCE:
 RRC HARDCOPY MAP

MAPID# 102

Distance from Property: 0.41 mi. SE

 API #:
 17730609
 LAT:
 29.3385
 LONG:
 -97.5896

 WELL #:
 1
 WELL TYPE:
 PLUGGED OIL WELL

 OPERATOR:
 MODERN EXPLORATION, INC.

 LEASENAME:
 KIFER -A

 TOTAL DEPTH:
 7654.00

 COMPLETION DATE:
 11/18/1980

 PLUG DATE
 03/22/1993

 WELL LOCATION SOURCE:
 RRC HARDCOPY MAP

MAPID# 103 Distance from Property: 0.44 mi. NW

 API #:
 17730707
 LAT:
 29.3968
 LONG:
 -97.6632

 WELL #:
 1
 WELL TYPE:
 PLUGGED OIL WELL

 OPERATOR:
 EVERGREEN OIL CORPORATION

 LEASENAME:
 BOOTHE, JAMES LEE

 TOTAL DEPTH:
 6405.00

 COMPLETION DATE:
 03/13/1981

 PLUG DATE
 10/16/1981

 WELL LOCATION SOURCE:
 RRC HARDCOPY MAP

MAPID# 104 Distance from Property: 0.44 mi. NE

 API #:
 17730815
 LAT:
 29.4018
 LONG:
 -97.5946

 WELL #:
 1
 WELL TYPE:
 PLUGGED OIL WELL

 OPERATOR:
 L & L PIPE & SUPPLY INC.

 LEASENAME:
 KNANDEL, JAMES

 TOTAL DEPTH:
 6783.00

 COMPLETION DATE:
 08/14/1985

 PLUG DATE
 07/17/1987

 WELL LOCATION SOURCE:
 RRC HARDCOPY MAP

MAPID# 105

Distance from Property: 0.44 mi. S

 API #:
 17731346
 LAT:
 29.3151
 LONG:
 -97.6181

 WELL #:
 3
 WELL TYPE:
 PLUGGED OIL WELL

 OPERATOR:
 WILSON, BILLY R.

 LEASENAME:
 CARL SAMPLE UNIT

 TOTAL DEPTH:
 7614.00

 COMPLETION DATE:
 10/06/1982

 PLUG DATE
 09/30/1993

 WELL LOCATION SOURCE:
 RRC HARDCOPY MAP



MAPID# 106 Distance from Property: 0.46 mi. W

 API #:
 17731224
 LAT:
 29.3458
 LONG:
 -97.6919

 WELL #:
 1
 WELL TYPE:
 PLUGGED OIL WELL

 OPERATOR:
 BKL WELL SERVICE

 LEASENAME:
 SHEFFIELD

 TOTAL DEPTH:
 6212.00

 COMPLETION DATE:
 04/19/1982

 PLUG DATE
 08/30/1991

 WELL LOCATION SOURCE:
 RRC HARDCOPY MAP

MAPID# 107

Distance from Property: 0.47 mi. SW

API #:177LAT:29.3026LONG:-97.6923WELL #:1WELL TYPE:DRY HOLEOPERATOR:NOT REPORTEDLEASENAME:NOT REPORTEDTOTAL DEPTH:NOT REPORTEDCOMPLETION DATE:NOT REPORTEDPLUG DATENOT REPORTEDWELL LOCATION SOURCE:RRC HARDCOPY MAP

MAPID# 108 Distance from Property: 0.48 mi. SW

 API #:
 17730681
 LAT:
 29.3322
 LONG:
 -97.6607

 WELL #:
 1
 WELL TYPE:
 PLUGGED OIL WELL

 OPERATOR:
 HMX INVESTMENTS, INC.

 LEASENAME:
 CRUNK

 TOTAL DEPTH:
 6787.00

 COMPLETION DATE:
 12/18/1980

 PLUG DATE
 09/06/1984

 WELL LOCATION SOURCE:
 RRC HARDCOPY MAP

MAPID# 109 Distance from Property: 0.50 mi. E

 API #:
 17730589
 LAT:
 29.3559
 LONG:
 -97.5669

 WELL #:
 1
 WELL TYPE:
 PLUGGED GAS WELL

 OPERATOR:
 MODERN EXPLORATION, INC.

 LEASENAME:
 KIEFER, MRS. L. A.

 TOTAL DEPTH:
 7790.00

 COMPLETION DATE:
 09/22/1982

 PLUG DATE
 03/24/1993

 WELL LOCATION SOURCE:
 RRC HARDCOPY MAP

MAPID# 110

Distance from Property: 0.51 mi. SW

 API #:
 17730210
 LAT:
 29.3270
 LONG:
 -97.6574

 WELL #:
 1
 WELL TYPE:
 PLUGGED OIL WELL

 OPERATOR:
 2-C OIL CO., INC.

 LEASENAME:
 CASKEY, EMMETT

 TOTAL DEPTH:
 6876.00

 COMPLETION DATE:
 12/20/1976

 PLUG DATE
 07/17/1984

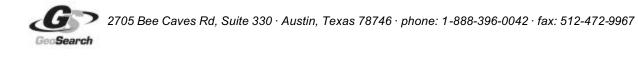
 WELL LOCATION SOURCE:
 RRC HARDCOPY MAP



OIL & GAS RECORD DEFINITIONS

- Map Id Number associated with well bore on Location Map.
- API Number: The American Petroleum Institute (API) number of the wellbore in which the well is located.
- Well Type: Type of Well (ex: Oil, Gas).
- Operator: Organization/Operator name as filed on RCC Organization Report Form (Form P-5).
- Lease Name: Name representing a lease.
- Total Depth: The maximum depth of the well bore.
- Completion Date: Date the well was completed.
- Status: Description if well is producing or plugged.

Well Location Source: Railroad Commission location source.



APPENDIX E

SITE PHOTOGRAPHS





Photo #1 - Photo view is to the southeast across the proposed well field area showing the surrounding area as undeveloped. Photo was taken from FM 1682.



Photo #2 – Photo was taken from State Highway 97 towards the north across the proposed well field area showing cattle pasture.





Photo #3 – Photo view is to the southeast across the proposed well field from County Road 132 just north of the intersection with County Road 153.



Photo #4 – Photo view is to the south from the intersection of County Road 103 and 150. Photo shows the surrounding area as agricultural fields.





Photo #5 – Photo view is to the south from County Road 145 and 132. Photo shows the proposed well field area. The surrounding area is agricultural.



Photo #6 – Photo view is to the southwest showing a private access to the proposed well field at the intersection of County Road 119 and an unnamed road.





Photo #7 – Photo view is to the west across County Road 118 from FM 108. Photo background shows the surrounding area as undeveloped.



Photo #8 – Photo view is to the northwest across a oil field service road along FM 108. Photo shows the surrounding area as a light wood area in the area of the proposed well field.





Photo #9 – Photo view is to the north across the proposed well field area from the intersection of FM 77 and FM 108.



Photo #10 – Photo view is to the north across the proposed well field area from FM 77 and County Road 179.





Photo #11 – Photo view is to the southeast along FM 77. Photo left shows the proposed well field area.



Photo #12 – Photo view is to the northwest across County Road 123 and County Road 133.





Photo #13 – Photo view is to the west from the intersection of County Road 133 and County Road 123. Photo view shows the proposed well field area.



Photo #14 – Photo view is to the southwest along FM 77. Photo shows the surrounding area as undeveloped.

